

Reproduced by permission of Ordnance Survey on behalf of HMSO. © Crown copyright and database right 2023. All rights reserved. Ordnance Survey Licence number 100024925. © Getmapping Plc and Bluesky International Limited 2023.

Silvicultural Thinning

Ν

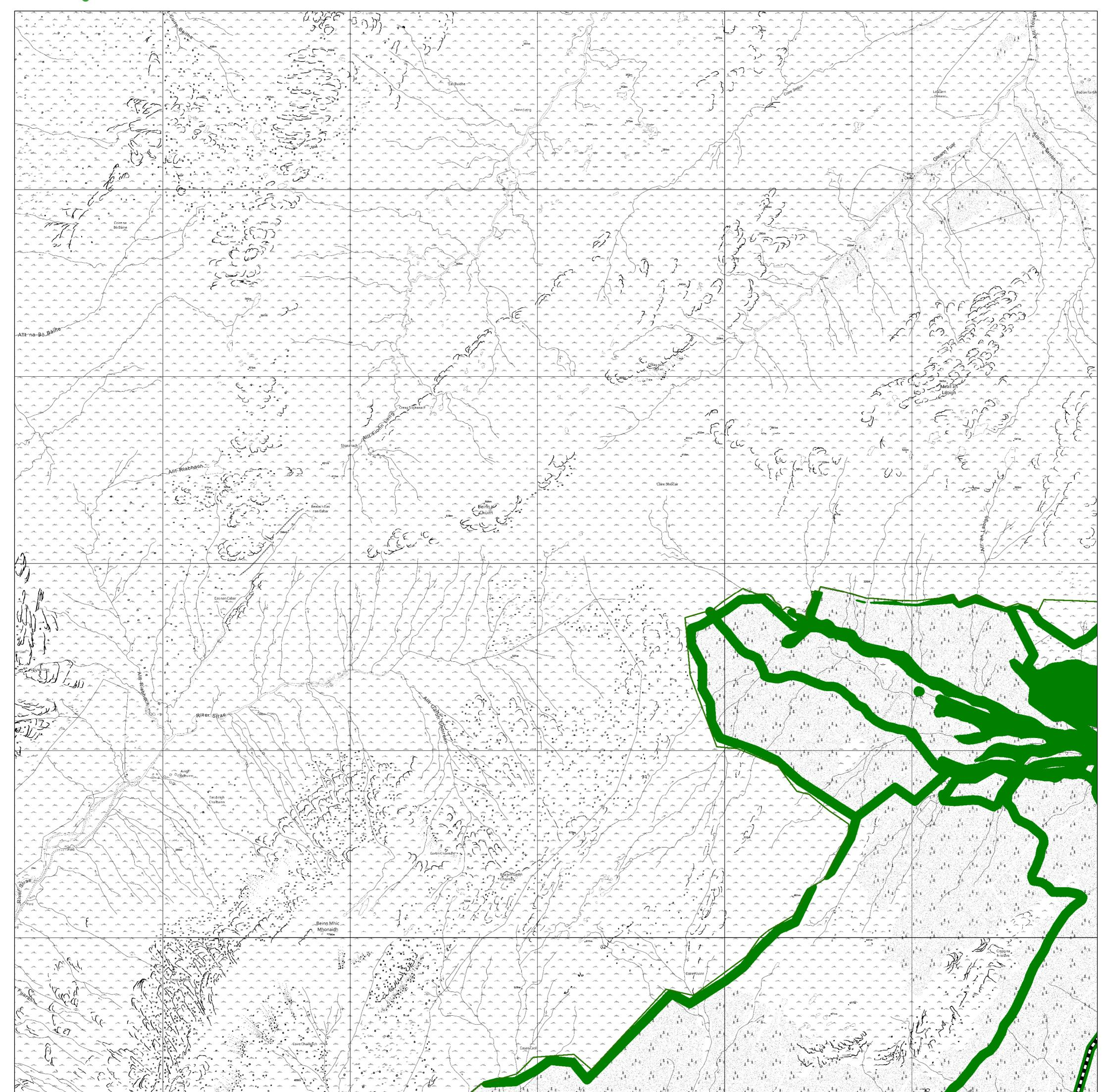
Silvicultural thinning is undertaken to achieve a silvicultural objective. This may involve the management of Continuous Cover Forestry (CCF) areas or thinning of clearfell crops to improve stem quality. There is usually a significant and measurable output in terms of both timber volume and economic output. The location of these areas is determined by site access, slope, soil conditions, exposure and crop characteristics. The areas shown for this type of thinning are indicative and implementation will depend on market conditions.

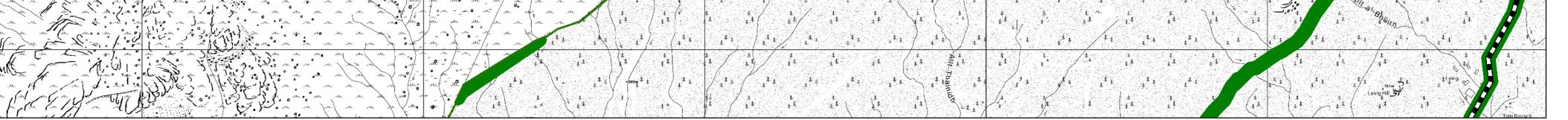
Scotland's national forests and land are responsibly managed to the UK Woodland Assurance Standard.



 $\nabla \mathbf{u}$







Map 5b(i) Thinning-	Legend	Legend	
Glen Orchy (north west)	Forest Roads		
	- E	Forest Roads	
Scale @ A1: 1:10,000		Blocks	
Date: 17/01/2023		Amenity thninning	

Author: Jeni West



Reproduced by permission of Ordnance Survey on behalf of HMSO. © Crown copyright and database right 2023. All rights reserved. Ordnance Survey Licence number 100024925. © Getmapping Plc and Bluesky International Limited 2023.

Silvicultural Thinning

Ν

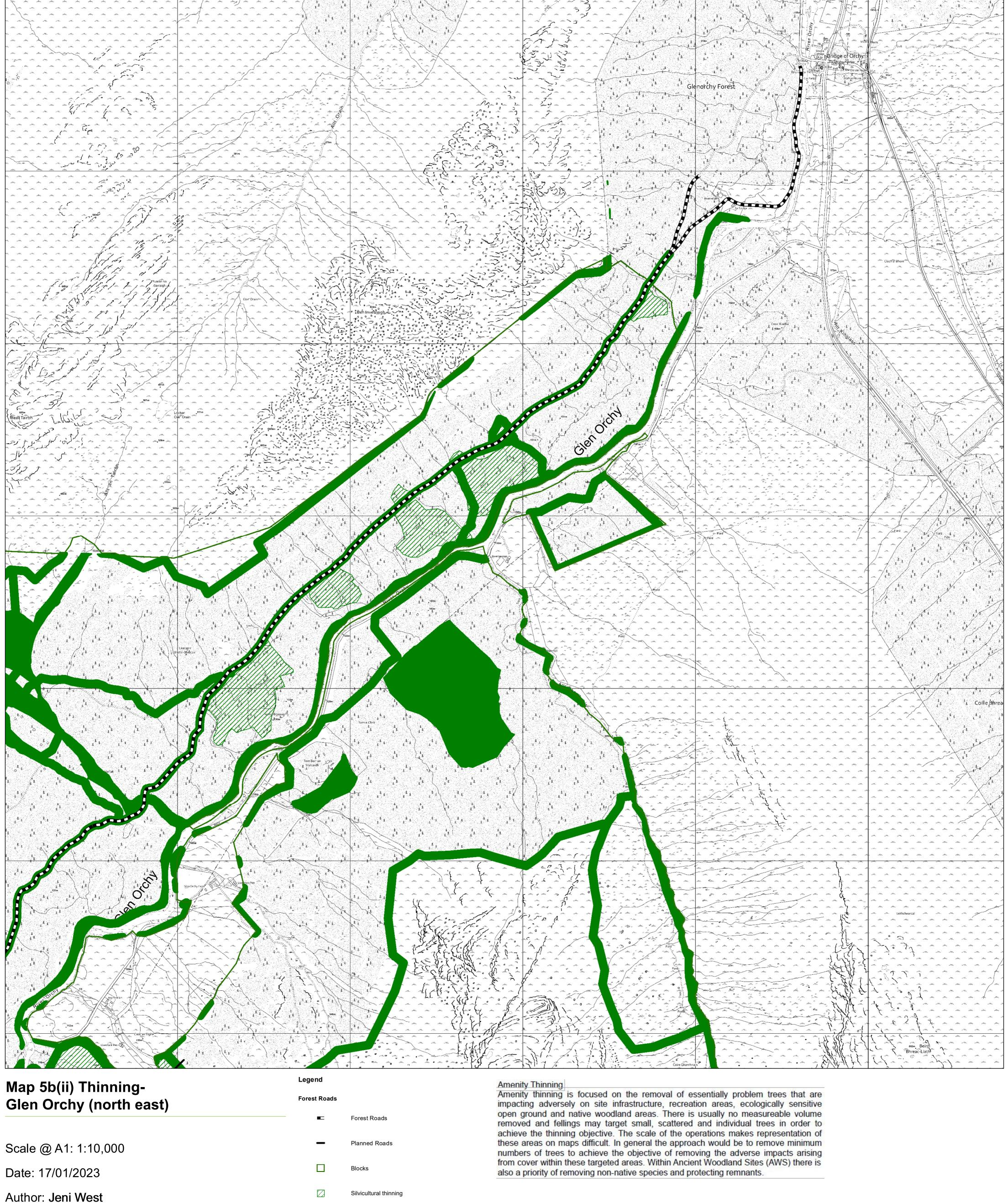
Silvicultural thinning is undertaken to achieve a silvicultural objective. This may involve the management of Continuous Cover Forestry (CCF) areas or thinning of clearfell crops to improve stem quality. There is usually a significant and measurable output in terms of both timber volume and economic output. The location of these areas is determined by site access, slope, soil conditions, exposure and crop characteristics. The areas shown for this type of thinning are indicative and implementation will depend on market conditions.


Amenity Thinning

Amenity thinning is focused on the removal of essentially problem trees that are impacting adversely on site infrastructure, recreation areas, ecologically sensitive open ground and native woodland areas. There is usually no measureable volume removed and fellings may target small, scattered and individual trees in order to achieve the thinning objective. The scale of the operations makes representation of these areas on maps difficult. In general the approach would be to remove minimum numbers of trees to achieve the objective of removing the adverse impacts arising from cover within these targeted areas. Within Ancient Woodland Sites (AWS) there is also a priority of removing non-native species and protecting remnants.









Reproduced by permission of Ordnance Survey on behalf of HMSO. © Crown copyright and database right 2023. All rights reserved. Ordnance Survey Licence number 100024925. © Getmapping Plc and Bluesky International Limited 2023.

Amenity thinning

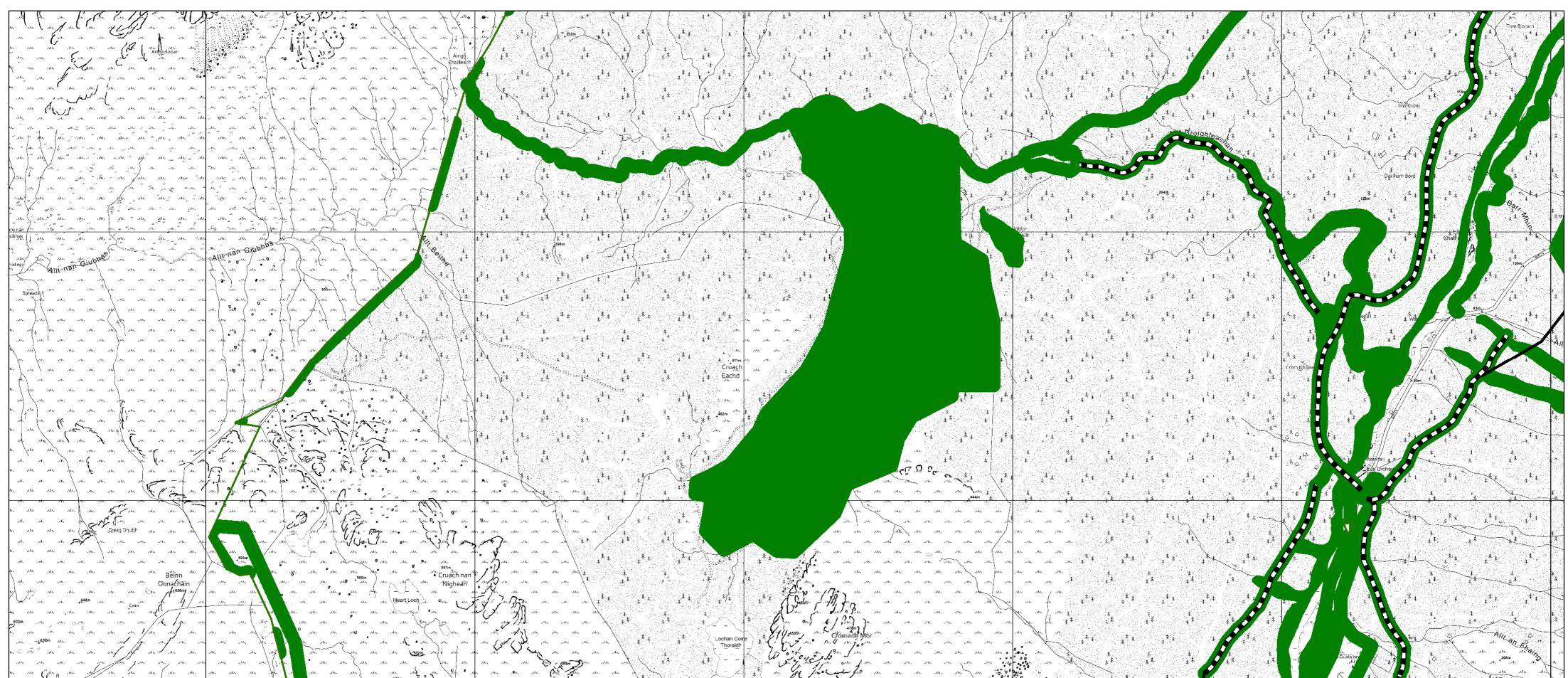
Silvicultural Thinning

Ν

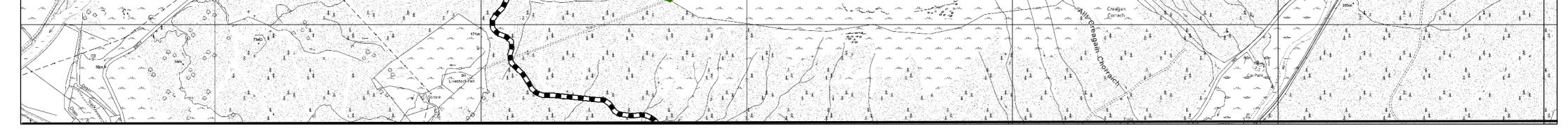
Silvicultural thinning is undertaken to achieve a silvicultural objective. This may involve the management of Continuous Cover Forestry (CCF) areas or thinning of clearfell crops to improve stem quality. There is usually a significant and measurable output in terms of both timber volume and economic output. The location of these areas is determined by site access, slope, soil conditions, exposure and crop characteristics. The areas shown for this type of thinning are indicative and implementation will depend on market conditions.







The affer a




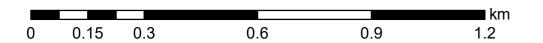
Map 5b(iii) Thinning-Glen Lochy (south west)

Scale @ A1: 1:10,000

Date: 17/01/2023

Author: Jeni West





Reproduced by permission of Ordnance Survey on behalf of HMSO. © Crown copyright and database right 2023. All rights reserved. Ordnance Survey Licence number 100024925. © Getmapping Plc and Bluesky International Limited 2023.

Silvicultural Thinning

Ν

Amenity thinning

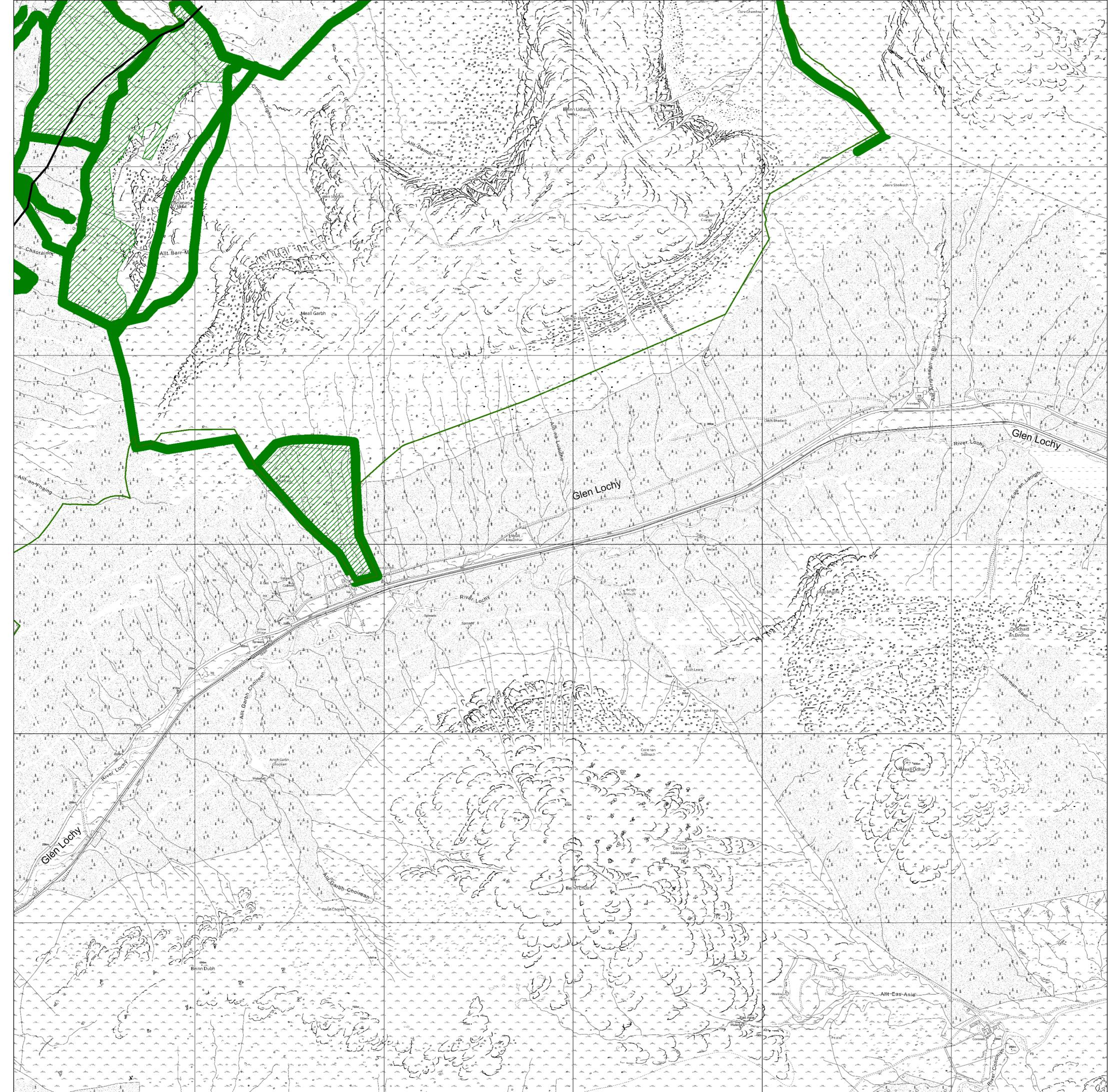
Silvicultural thinning is undertaken to achieve a silvicultural objective. This may involve the management of Continuous Cover Forestry (CCF) areas or thinning of clearfell crops to improve stem quality. There is usually a significant and measurable output in terms of both timber volume and economic output. The location of these areas is determined by site access, slope, soil conditions, exposure and crop characteristics. The areas shown for this type of thinning are indicative and implementation will depend on market conditions.

Amenity Thinning


Amenity thinning is focused on the removal of essentially problem trees that are impacting adversely on site infrastructure, recreation areas, ecologically sensitive open ground and native woodland areas. There is usually no measureable volume removed and fellings may target small, scattered and individual trees in order to achieve the thinning objective. The scale of the operations makes representation of these areas on maps difficult. In general the approach would be to remove minimum numbers of trees to achieve the objective of removing the adverse impacts arising from cover within these targeted areas. Within Ancient Woodland Sites (AWS) there is also a priority of removing non-native species and protecting remnants.







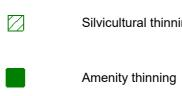
	stand and the part and the stand of
A share the star star star star star star star star	Find an and the second for the first
I we see see and for the for the see and the se	المر بالد إيادة مالد علي كالد كالد بالد بالد بالد الم
the state of the s	
	I was not not not not have not too was
and the set of and th	the atte atte atte atte atte atte atte
the stand of the second of the	
	and have also also also from the former
I want a de afa a a a a a a a a a a a a a a a a a	the atte atte atte atte atte atte atte
the state of the second and and and and and and and and and a	alle alle alle alle alle alle alle alle
$\left[\left(\frac{1}{2} \right) + \left(\frac{1}{2$	
	and and the one one one one the o
$\frac{222m}{4} = \frac{1}{4} = \frac$, which which when when when when when have
Lichard and the second and the secon	
The state and th	ally ally ally ally ally ally ally ally



Author: Jeni West



Reproduced by permission of Ordnance Survey on behalf of HMSO. © Crown copyright and database right 2023. All rights reserved. Ordnance Survey Licence number 100024925. © Getmapping Plc and Bluesky International Limited 2023.



Silvicultural Thinning

Ν

Silvicultural thinning is undertaken to achieve a silvicultural objective. This may involve the management of Continuous Cover Forestry (CCF) areas or thinning of clearfell crops to improve stem quality. There is usually a significant and measurable output in terms of both timber volume and economic output. The location of these areas is determined by site access, slope, soil conditions, exposure and crop characteristics. The areas shown for this type of thinning are indicative and implementation will depend on market conditions.

Scotland's national forests and land are responsibly managed to the UK Woodland Assurance Standard.



11

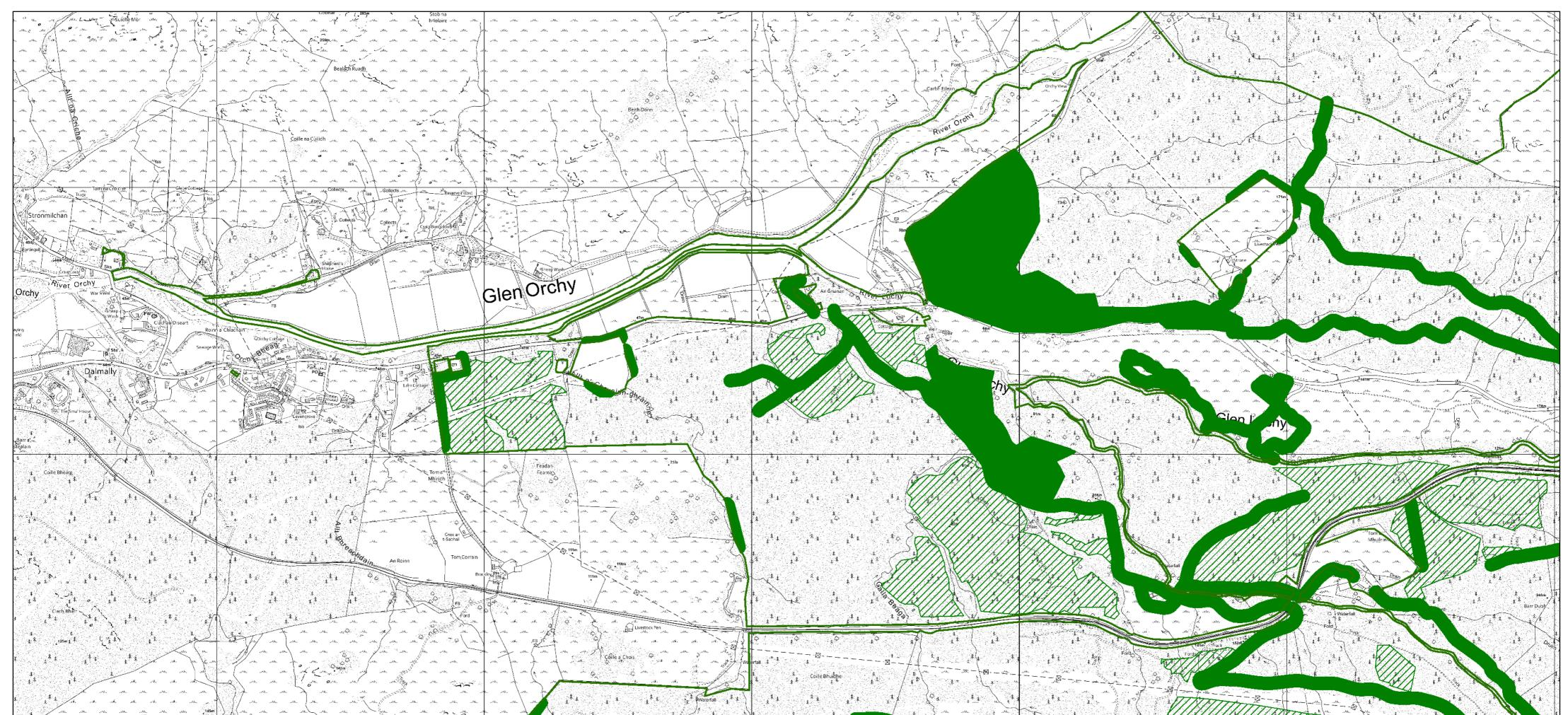
Amenity Thinning Amenity thinning is focused on the removal of essentially problem trees that are impacting adversely on site infrastructure, recreation areas, ecologically sensitive open ground and native woodland areas. There is usually no measureable volume removed and fellings may target small, scattered and individual trees in order to achieve the thinning objective. The scale of the operations makes representation of these areas on maps difficult. In general the approach would be to remove minimum

also a priority of removing non-native species and protecting remnants.

numbers of trees to achieve the objective of removing the adverse impacts arising

from cover within these targeted areas. Within Ancient Woodland Sites (AWS) there is





 $\frac{d(t_{1} - dt_{2})}{dt_{2}} = \frac{d(t_{1} - dt_{2})}{dt_{2}} = \frac{d(t_{2} - dt_{2})}{dt_{2}}$

alle de alle d

 $\frac{\partial h_{1}}{\partial t_{2}} = \frac{\partial h_{2}}{\partial t_{2}}$

abbe = abbe =

The other other

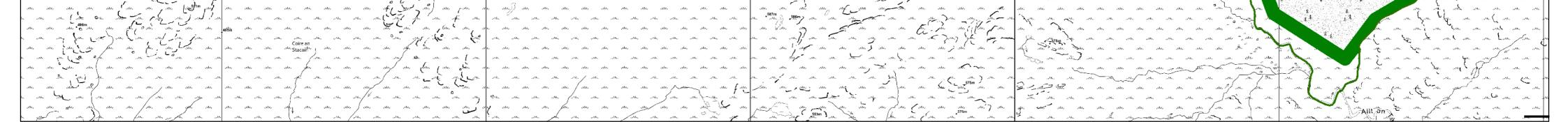
 $\begin{array}{c} dv_{1} \\ dv_{2} \\ dv_{3} \\ dv_{4} \\ dv_{5} \\ dv_{6} \\ dv_{$

 $\frac{dt_{tr}}{dt_{tr}} = \frac{dt_{tr}}{dt_{tr}} = \frac{dt_{tr}}{dt_{tr}}$

 $\frac{1}{2} \frac{1}{2} \frac{1}$

Airigh Uache M_{12} M_{12

 $\begin{array}{c} \begin{array}{c} \begin{array}{c} & & & \\$



Map 5c(i) Thinning-	Legend	
Succoth (west)		Blocks
		Silvicultural thinning
Scale @ A1: 1:10,000		Amenity thinning

Ν

Date: 16/01/2023

Author: Jeni West



Reproduced by permission of Ordnance Survey on behalf of HMSO. © Crown copyright and database right 2023. All rights reserved. Ordnance Survey Licence number 100024925. © Getmapping Plc and Bluesky International Limited 2023.

Amenity Thinning

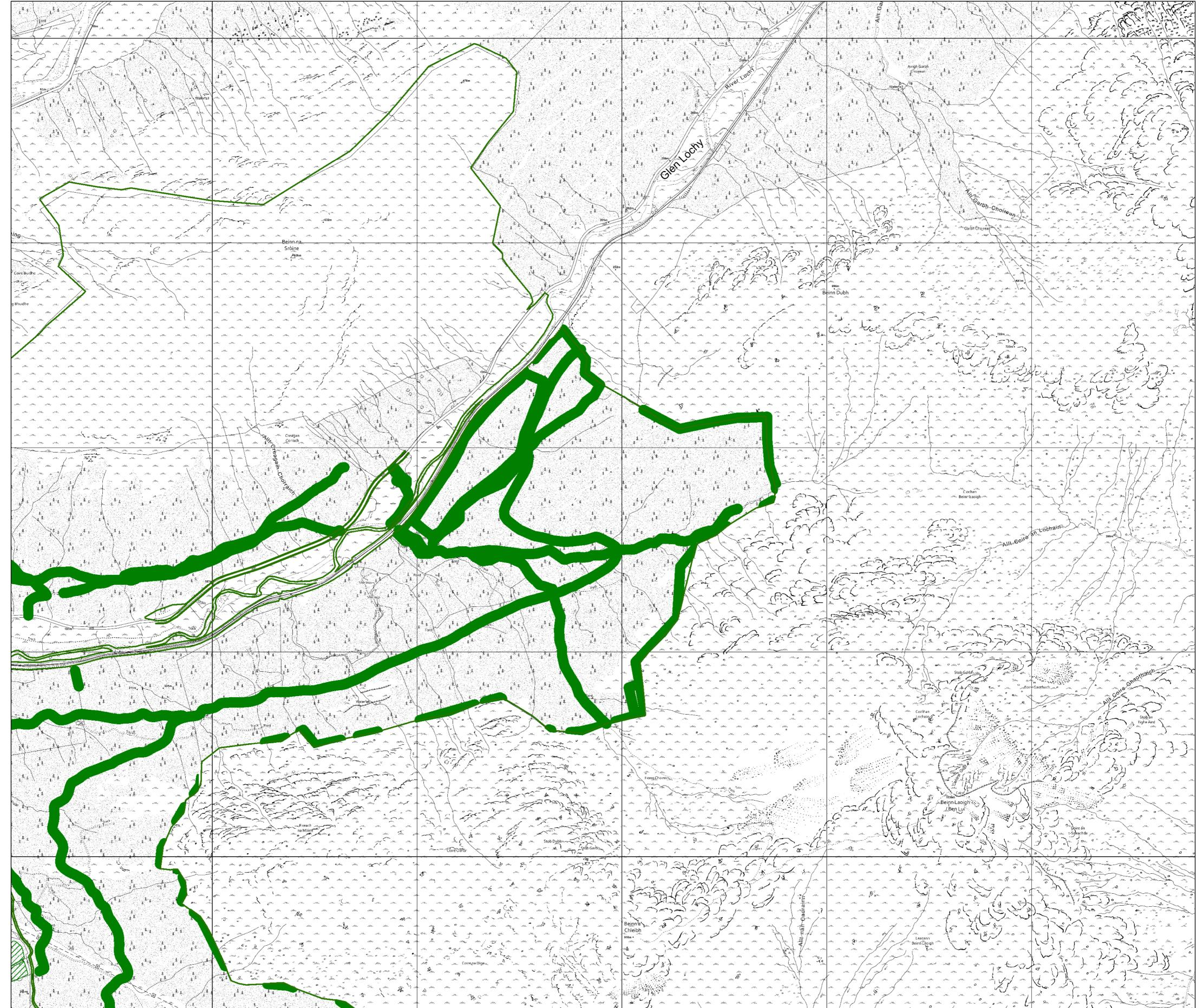
Amenity thinning is focused on the removal of essentially problem trees that are impacting adversely on site infrastructure, recreation areas, ecologically sensitive open ground and native woodland areas. There is usually no measureable volume removed and fellings may target small, scattered and individual trees in order to achieve the thinning objective. The scale of the operations makes representation of these areas on maps difficult. In general the approach would be to remove minimum numbers of trees to achieve the objective of removing the adverse impacts arising from cover within these targeted areas. Within Ancient Woodland Sites (AWS) there is also a priority of removing non-native species and protecting remnants.

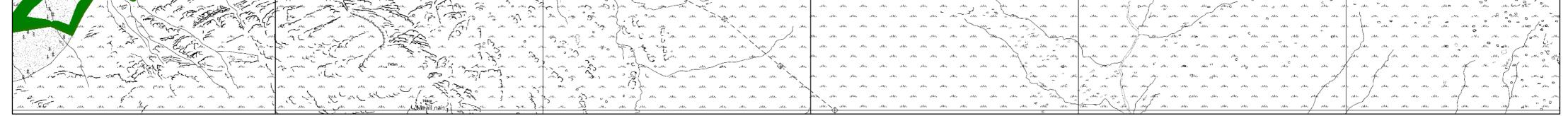
Silvicultural Thinning

Silvicultural thinning is undertaken to achieve a silvicultural objective. This may involve the management of Continuous Cover Forestry (CCF) areas or thinning of clearfell crops to improve stem quality. There is usually a significant and measurable output in terms of both timber volume and economic output. The location of these areas is determined by site access, slope, soil conditions, exposure and crop characteristics. The areas shown for this type of thinning are indicative and implementation will depend on market conditions.









Map 5c(ii) Thinning-	Legend	
Succoth (east)		Blocks
		Silvicultural thinning
Scale @ A1: 1:10,000		Amenity thinning

Ν

Date: 16/01/2023

Author: Jeni West



Reproduced by permission of Ordnance Survey on behalf of HMSO. © Crown copyright and database right 2023. All rights reserved. Ordnance Survey Licence number 100024925. © Getmapping Plc and Bluesky International Limited 2023.

Silvicultural Thinning

Silvicultural thinning is undertaken to achieve a silvicultural objective. This may involve the management of Continuous Cover Forestry (CCF) areas or thinning of clearfell crops to improve stem quality. There is usually a significant and measurable output in terms of both timber volume and economic output. The location of these areas is determined by site access, slope, soil conditions, exposure and crop characteristics. The areas shown for this type of thinning are indicative and implementation will depend on market conditions.

Amenity Thinning

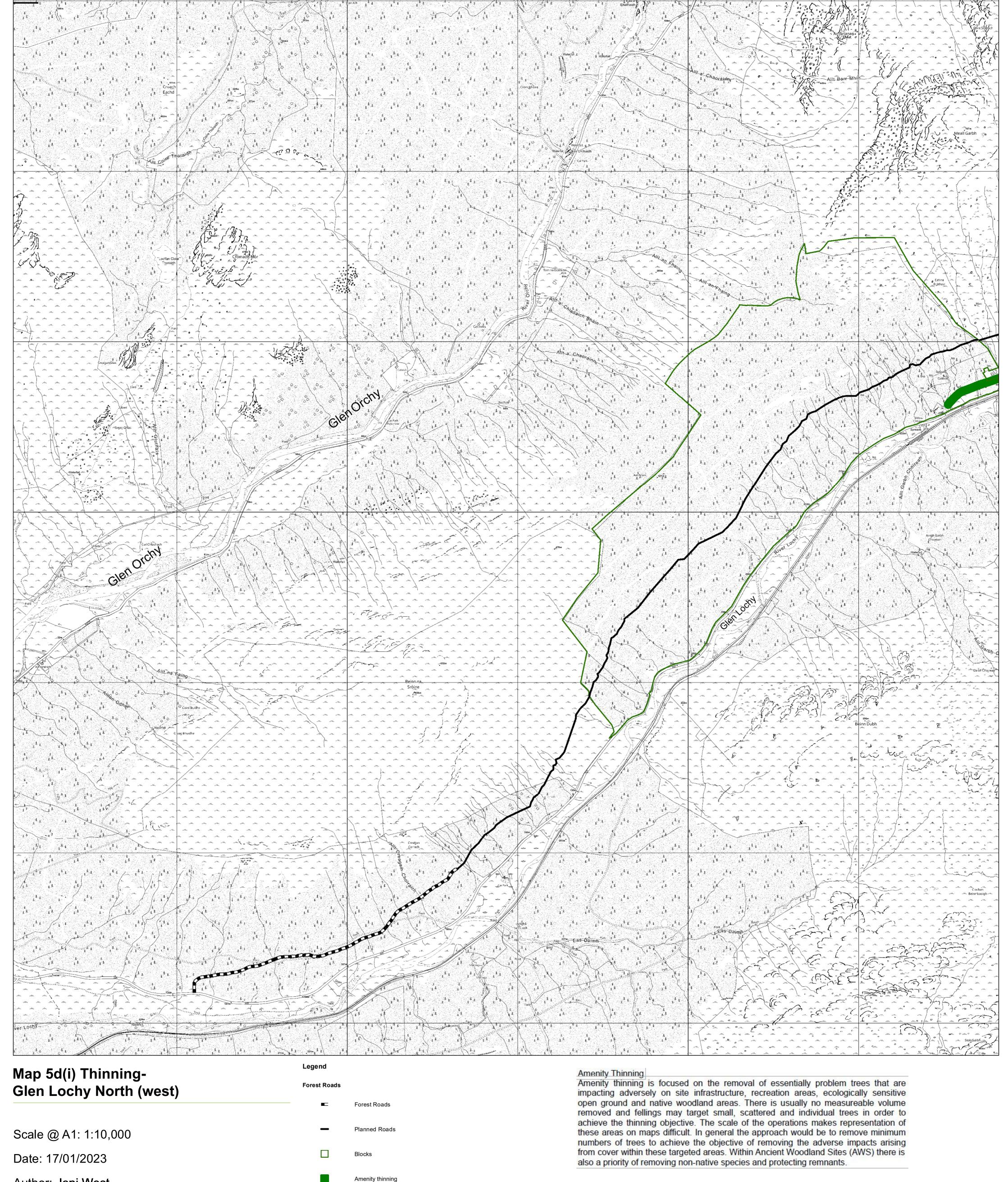
Amenity thinning is focused on the removal of essentially problem trees that are impacting adversely on site infrastructure, recreation areas, ecologically sensitive open ground and native woodland areas. There is usually no measureable volume removed and fellings may target small, scattered and individual trees in order to achieve the thinning objective. The scale of the operations makes representation of these areas on maps difficult. In general the approach would be to remove minimum numbers of trees to achieve the objective of removing the adverse impacts arising from cover within these targeted areas. Within Ancient Woodland Sites (AWS) there is also a priority of removing non-native species and protecting remnants.

> Scotland's national forests and land are responsibly managed to the UK Woodland Assurance Standard.

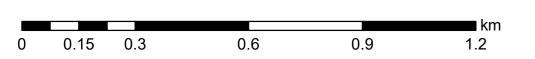


V2~





Author: Jeni West



Reproduced by permission of Ordnance Survey on behalf of HMSO. © Crown copyright and database right 2023. All rights reserved. Ordnance Survey Licence number 100024925. © Getmapping Plc and Bluesky International Limited 2023.

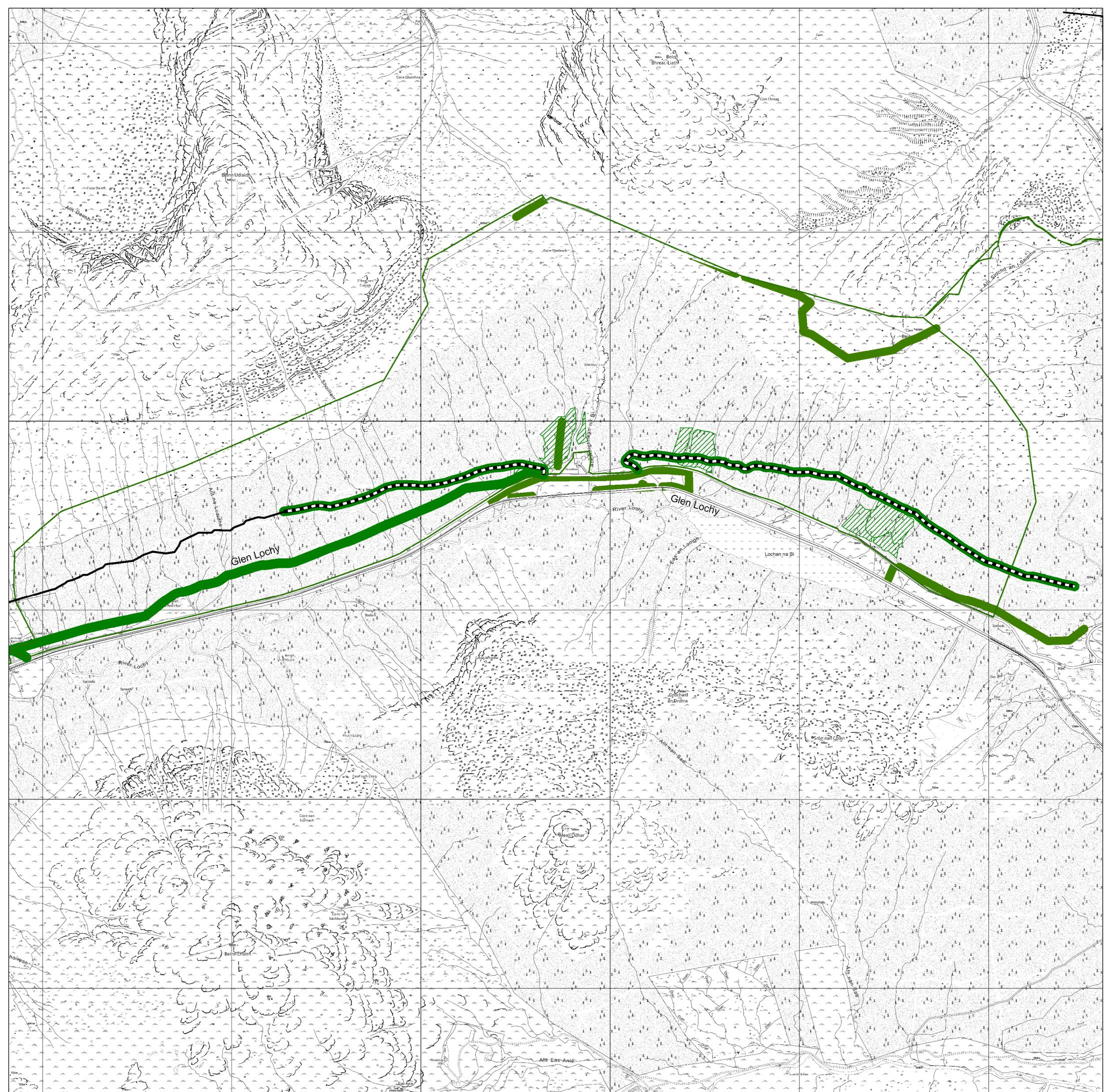
Silvicultural Thinning

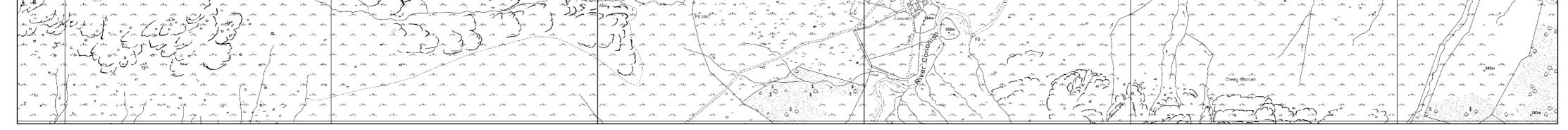
Ν

Silvicultural thinning is undertaken to achieve a silvicultural objective. This may involve the management of Continuous Cover Forestry (CCF) areas or thinning of clearfell crops to improve stem quality. There is usually a significant and measurable output in terms of both timber volume and economic output. The location of these areas is determined by site access, slope, soil conditions, exposure and crop characteristics. The areas shown for this type of thinning are indicative and implementation will depend on market conditions.

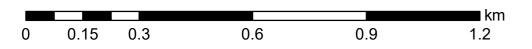




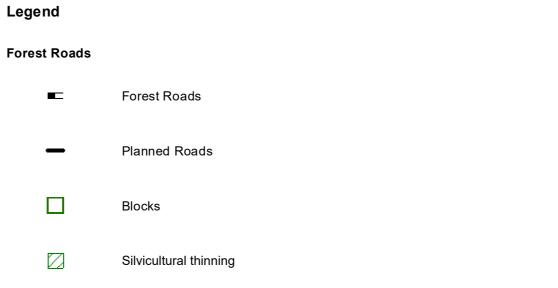




Legend Map 5d(ii) Thinning-**Forest Roads Glen Lochy North (east)** Scale @ A1: 1:10,000 Date: 17/01/2023 \square Author: Jeni West



Reproduced by permission of Ordnance Survey on behalf of HMSO. © Crown copyright and database right 2023. All rights reserved. Ordnance Survey Licence number 100024925. © Getmapping Plc and Bluesky International Limited 2023.



Amenity thinning

Silvicultural Thinning

Ν

Silvicultural thinning is undertaken to achieve a silvicultural objective. This may involve the management of Continuous Cover Forestry (CCF) areas or thinning of clearfell crops to improve stem quality. There is usually a significant and measurable output in terms of both timber volume and economic output. The location of these areas is determined by site access, slope, soil conditions, exposure and crop characteristics. The areas shown for this type of thinning are indicative and implementation will depend on market conditions.

Amenity Thinning

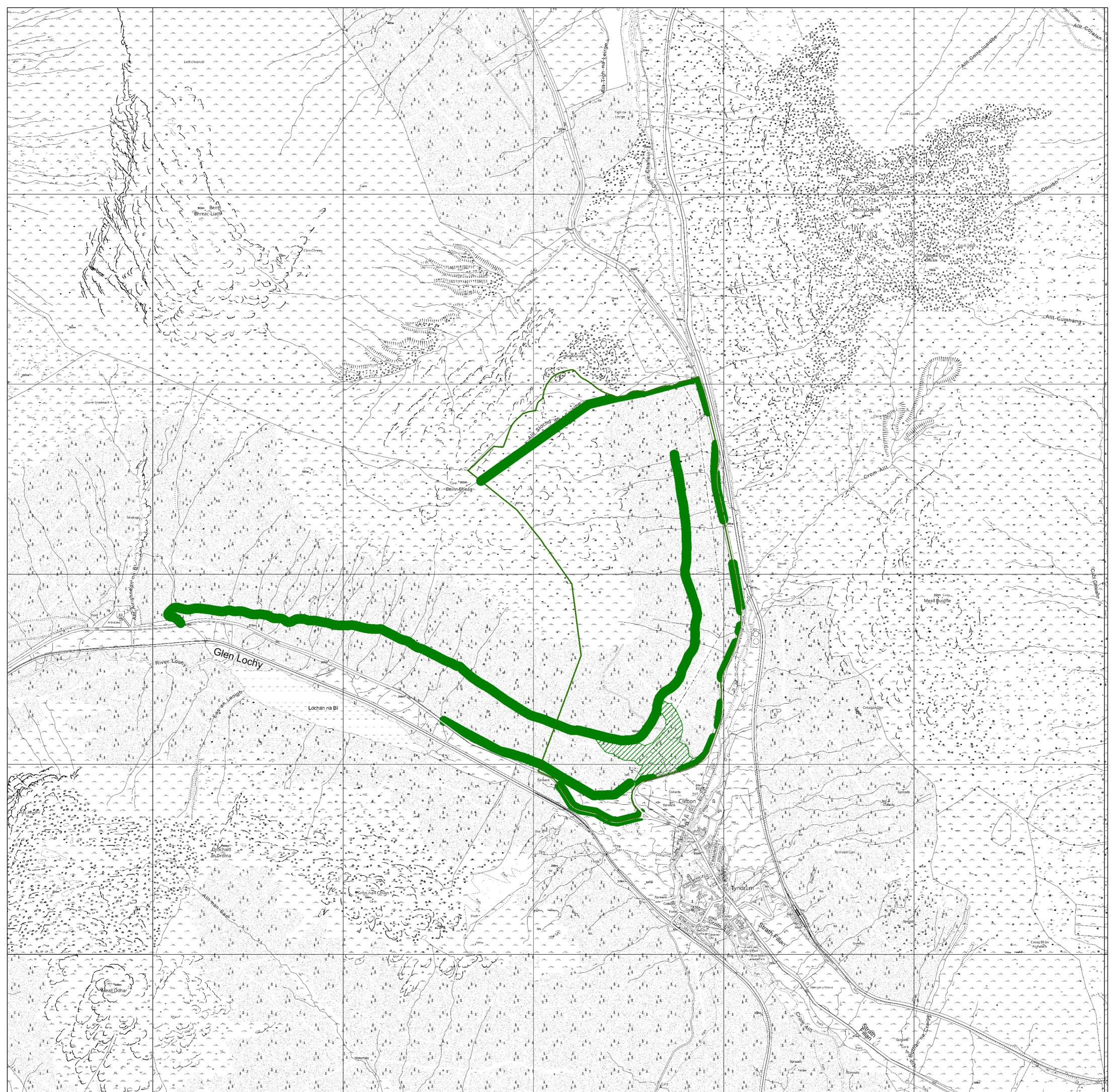
Amenity thinning is focused on the removal of essentially problem trees that are impacting adversely on site infrastructure, recreation areas, ecologically sensitive open ground and native woodland areas. There is usually no measureable volume removed and fellings may target small, scattered and individual trees in order to achieve the thinning objective. The scale of the operations makes representation of these areas on maps difficult. In general the approach would be to remove minimum numbers of trees to achieve the objective of removing the adverse impacts arising from cover within these targeted areas. Within Ancient Woodland Sites (AWS) there is also a priority of removing non-native species and protecting remnants.

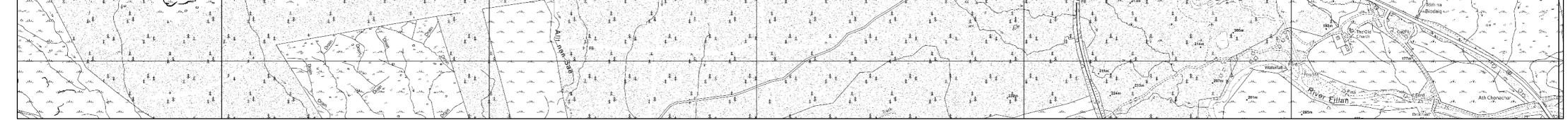
> Scotland's national forests and land are responsibly managed to the UK Woodland Assurance Standard.



V 12







Map 5e Thinning-	Legend	
Glen Lochy North addition		Blocks
		Silvicultural thinning
Scale @ A1: 1:10,000		Amenity thinning

Silvicultural Thinning

Silvicultural thinning is undertaken to achieve a silvicultural objective. This may involve the management of Continuous Cover Forestry (CCF) areas or thinning of clearfell crops to improve stem quality. There is usually a significant and measurable output in terms of both timber volume and economic output. The location of these areas is determined by site access, slope, soil conditions, exposure and crop characteristics. The areas shown for this type of thinning are indicative and implementation will depend on market conditions.

Amenity Thinning

Amenity thinning is focused on the removal of essentially problem trees that are impacting adversely on site infrastructure, recreation areas, ecologically sensitive open ground and native woodland areas. There is usually no measureable volume removed and fellings may target small, scattered and individual trees in order to achieve the thinning objective. The scale of the operations makes representation of these areas on maps difficult. In general the approach would be to remove minimum numbers of trees to achieve the objective of removing the adverse impacts arising from cover within these targeted areas. Within Ancient Woodland Sites (AWS) there is also a priority of removing non-native species and protecting remnants.

> Scotland's national forests and land are responsibly managed to the UK Woodland Assurance Standard.



くら

Reproduced by permission of Ordnance Survey on behalf of HMSO. © Crown copyright and database right 2023. All rights reserved. Ordnance Survey Licence number 100024925. © Getmapping Plc and Bluesky International Limited 2023.

0.6

0.9

1.2

Date: 16/01/2023

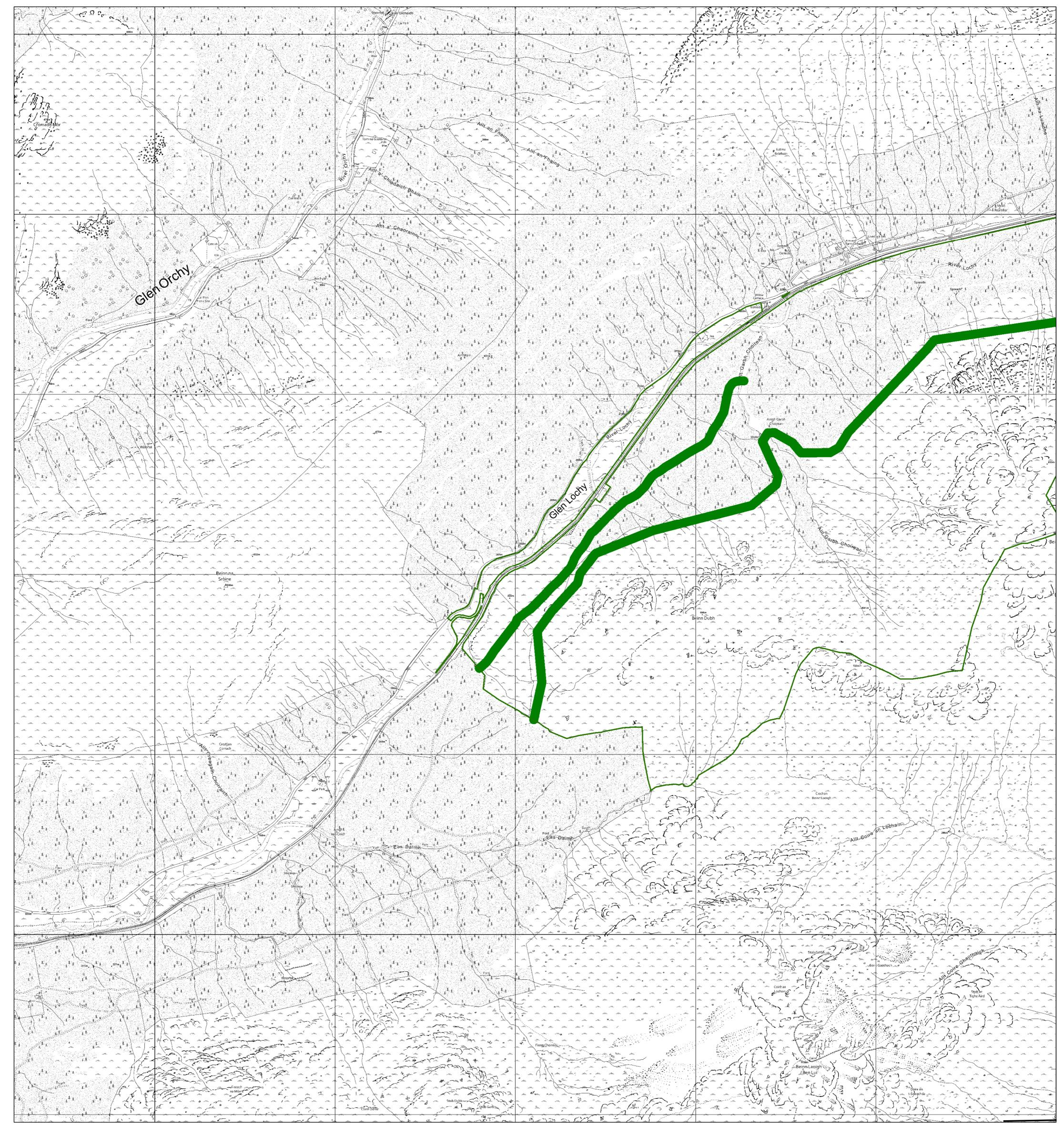
Author: Jeni West

0.15 0.3

0

Ν



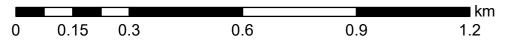


Map 5f(i) Thinning-Glen Lochy South (west)

Scale @ A1: 1:10,000

Date: 16/01/2023

Author: Jeni West



Reproduced by permission of Ordnance Survey on behalf of HMSO. © Crown copyright and database right 2023. All rights reserved. Ordnance Survey Licence number 100024925. © Getmapping Plc and Bluesky International Limited 2023.

Blocks

Legend

Amenity thinning

Silvicultural Thinning

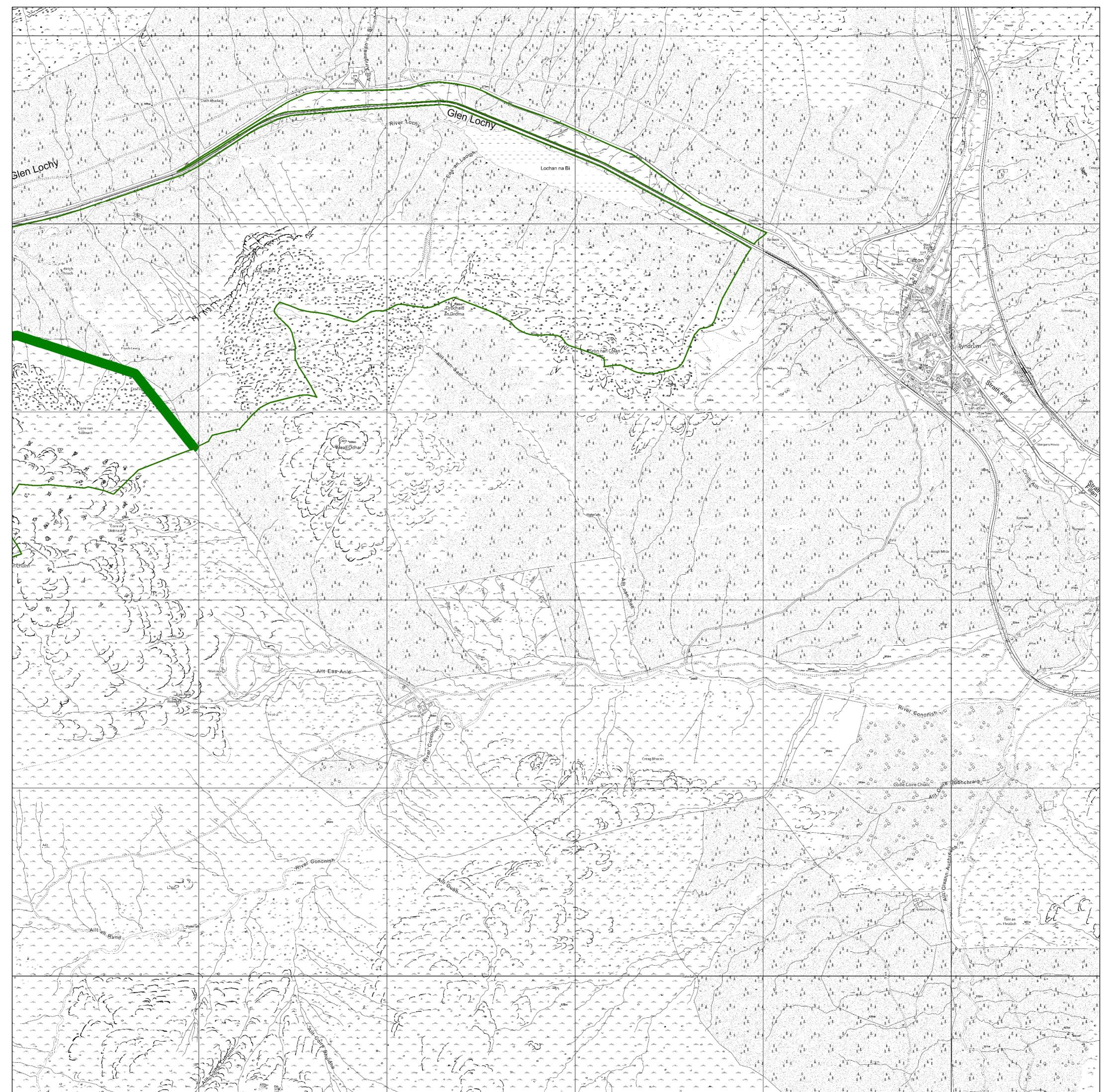
Silvicultural thinning is undertaken to achieve a silvicultural objective. This may involve the management of Continuous Cover Forestry (CCF) areas or thinning of clearfell crops to improve stem quality. There is usually a significant and measurable output in terms of both timber volume and economic output. The location of these areas is determined by site access, slope, soil conditions, exposure and crop characteristics. The areas shown for this type of thinning are indicative and implementation will depend on market conditions.

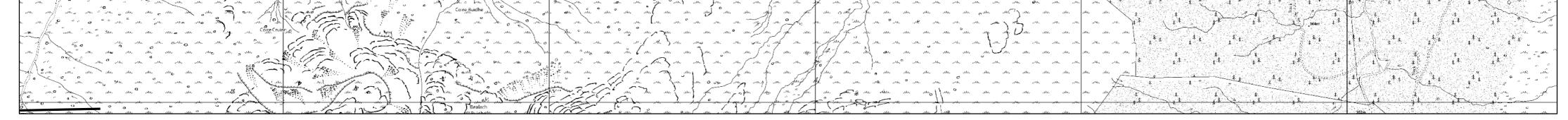
Amenity Thinning

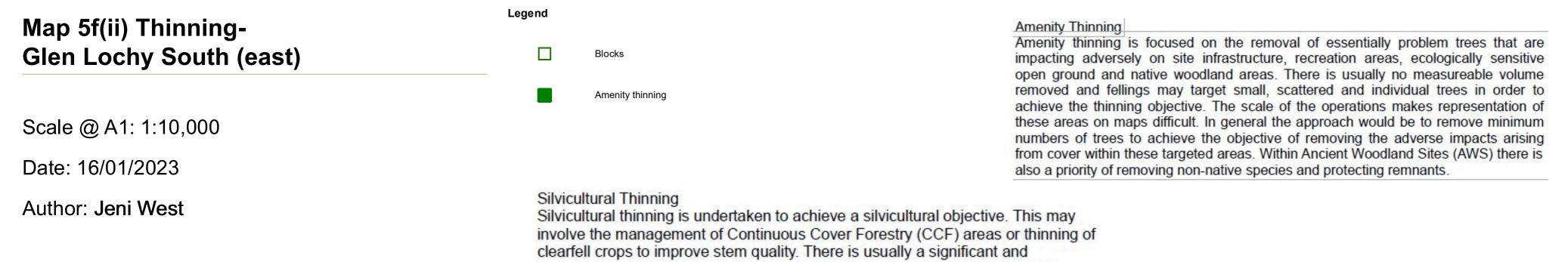
Amenity thinning is focused on the removal of essentially problem trees that are impacting adversely on site infrastructure, recreation areas, ecologically sensitive open ground and native woodland areas. There is usually no measureable volume removed and fellings may target small, scattered and individual trees in order to achieve the thinning objective. The scale of the operations makes representation of these areas on maps difficult. In general the approach would be to remove minimum numbers of trees to achieve the objective of removing the adverse impacts arising from cover within these targeted areas. Within Ancient Woodland Sites (AWS) there is also a priority of removing non-native species and protecting remnants.














Ν

Reproduced by permission of Ordnance Survey on behalf of HMSO. © Crown copyright and database right 2023. All rights reserved. Ordnance Survey Licence number 100024925. © Getmapping Plc and Bluesky International Limited 2023.

Silvicultural thinning is undertaken to achieve a silvicultural objective. This may involve the management of Continuous Cover Forestry (CCF) areas or thinning of clearfell crops to improve stem quality. There is usually a significant and measurable output in terms of both timber volume and economic output. The location of these areas is determined by site access, slope, soil conditions, exposure and crop characteristics. The areas shown for this type of thinning are indicative and implementation will depend on market conditions.





Forestry andCoilltearachd agusLand ScotlandFearann Alba

Map 5g Thinning-**Glen Lochy South addition**

Author: Jeni West

Scale @ A1: 1:10,000

Date: 16/01/2023

Legend

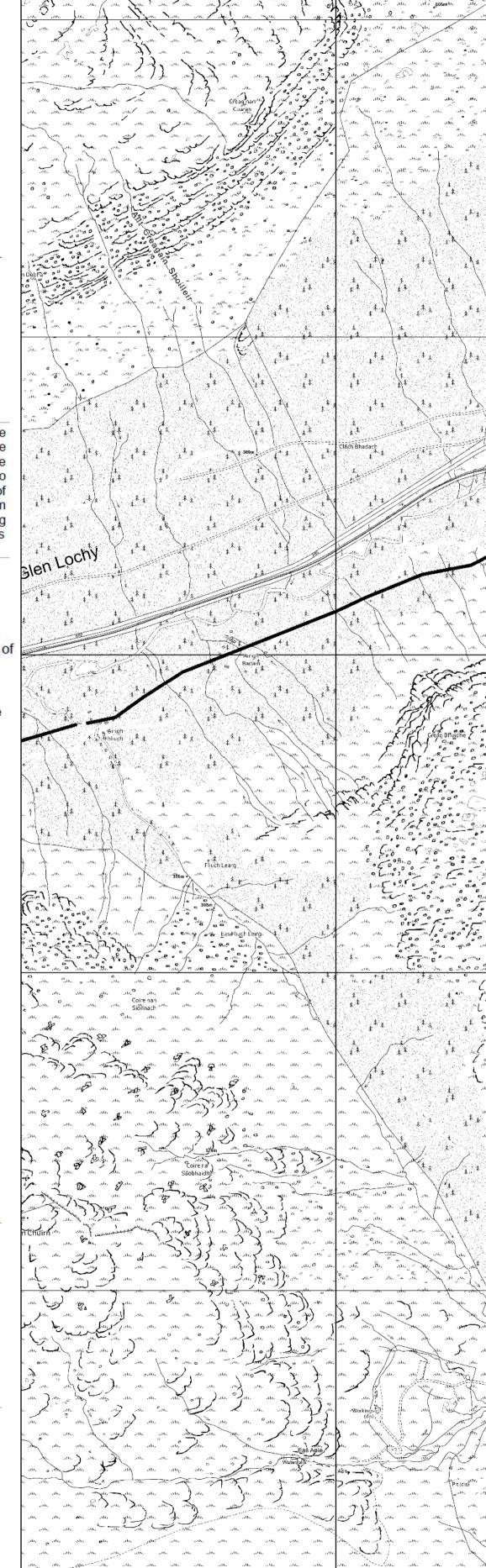
- \square Silvicultural thinning

Amenity Thinning

Amenity thinning is focused on the removal of essentially problem trees that are impacting adversely on site infrastructure, recreation areas, ecologically sensitive open ground and native woodland areas. There is usually no measureable volume removed and fellings may target small, scattered and individual trees in order to achieve the thinning objective. The scale of the operations makes representation of these areas on maps difficult. In general the approach would be to remove minimum numbers of trees to achieve the objective of removing the adverse impacts arising from cover within these targeted areas. Within Ancient Woodland Sites (AWS) there is also a priority of removing non-native species and protecting remnants.

Silvicultural Thinning

Silvicultural thinning is undertaken to achieve a silvicultural objective. This may involve the management of Continuous Cover Forestry (CCF) areas or thinning of clearfell crops to improve stem quality. There is usually a significant and measurable output in terms of both timber volume and economic output. The location of these areas is determined by site access, slope, soil conditions, exposure and crop characteristics. The areas shown for this type of thinning are indicative and implementation will depend on market conditions.



0 0.07**5**.15 0.3 0.45 0.6



Reproduced by permission of Ordnance Survey on behalf of HMSO. © Crown copyright and database right 2023. All rights reserved. Ordnance Survey Licence number 100024925. © Getmapping Plc and Bluesky International Limited 2023.

Scotland's national forests and land are responsibly managed to the UK Woodland Assurance Standard.



PEFC/16-40-1002 Promoting Sustainable Forest Management www.pefc.org



