

Coilltearachd agus Fearann Alba

East Region

Dallas land management plan

Map 7 Thinning coupes

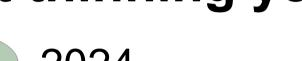
Scale 1:8,500 @ A1

Date July 2020

Next thinning year

2024







2027









Reproduced by permission of Ordnance Survey on behalf of HMSO. © Crown copyright and database right [2020]. All rights reserved. Ordnance Survey Licence number [100021242].

© Getmapping Plc and Bluesky International Limited 2020.

Scotland's National Forest Estate is responsibly managed to the **UK Woodland** Assurance Standard.





