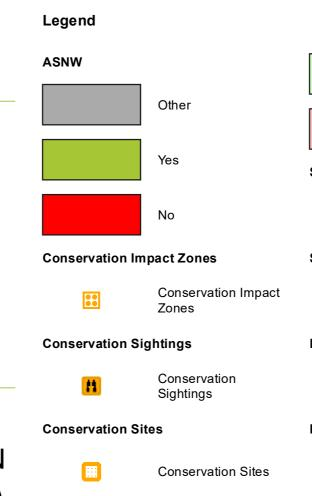


## **Conservation & Heritage**

Scale @ A1: 1:15,000 Date: 31/07/2024


Author: Mandie Currie

0.5



Other

**PAWS** 



Special Protection Areas National Scenic Areas (Scot.)

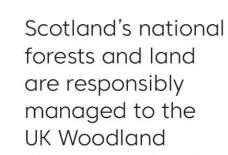
**Planned Roads** 

## National Scenic Areas Heritage Heritage

Planned Roads

## Forest Roads Forest Roads

Land Management Plan Areas Land Management Plan Areas







Reproduced by permission of Ordnance Survey on behalf of HMSO. © Crown copyright and database right 2024. All rights reserved. Ordnance Survey Licence number 100024925.
© Getmapping Plc and Bluesky International Limited 2024.

1.5

Assurance Standard.