

Scale @ A1: 1:40,000

Date: 08/12/2022

Author: Jeni West



Reproduced by permission of Ordnance Survey on behalf of HMSO. © Crown copyright and database right 2022. All rights reserved. Ordnance Survey Licence number 100024925. © Getmapping Plc and Bluesky International Limited 2022.



Scotland's national forests and land are responsibly managed to the UK Woodland Assurance Standard.



งญ



Forestry and Land Scotland

Glen Orchy and Glen Lochy Overall Context Designations Map

Author: U320903 Date: 12/05/2021 Scale @ A0: 1:25,000



All rights reserved. Ordnance Survey Licence number [100021242].

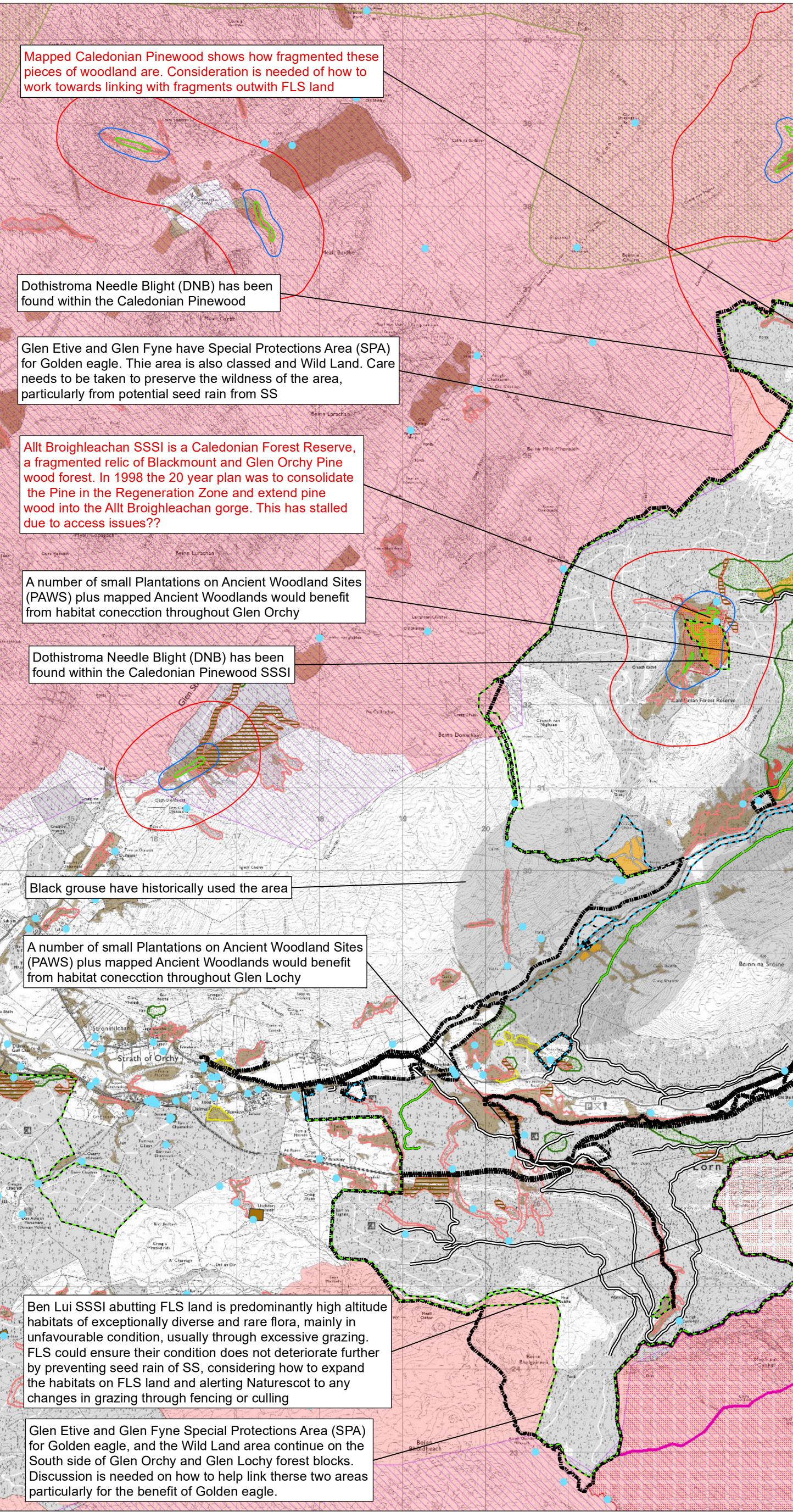
© Getmapping Plc and Bluesky International Limited 2021.

Scotland's National Forest Estate is responsibly managed to the UK Woodland Assurance Standard.





Coilltearachd agus Fearann Alba



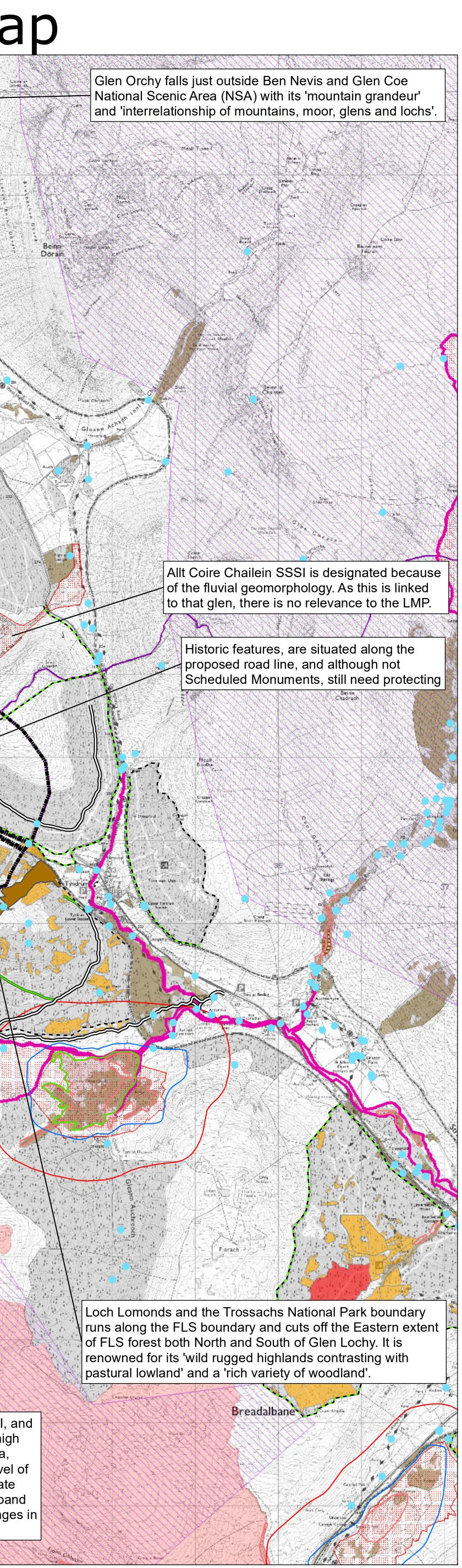
Glen Orchy Glen Lochy Land Management Plan Context Designations map

Lorn

Ben Lui SAC, covers rou follows the same objective altitude priority habitats of mainly in unfavourable of grazing. FLS should ensite further by preventing sec

Ben Lui SAC, covers roughly the same area as Ben Lui SSSI, and follows the same objectives. It incudes 2 EU predominantly high altitude priority habitats of exceptionally diverse and rare flora, mainly in unfavourable condition, that are sensitive to the level of grazing. FLS should ensure their condition does not deteriorate further by preventing seed rain of SS, considering how to expand he habitats on FLS land, and alerting Naturescot to any changes in grazing either through fencing or culling.

Beinn Dubhchraig





Forestry and Land Scotland

Glen Orchy and Glen Lochy Overall Context Non Designations

Author: U320903

Date: 12/05/2021

Scale @ A0: 1:25,000

 Munros&TopsV5 	planned_roads
—— Public A Road	Extent of associated
Railways	Rhododendron populations
Wind	Highest priority
Access Agreement Closed	woodlands for Rhododendron control
Fences (Scot.)	Glen Orchy Glen Lochy FLS boundary
Condition	Agreements Closed
Excellent condition fence	Agricultural Agreements
Good condition fence	Closed
Poor condition fence	Renewables Agreements Closed
Very Poor condition fence	Agreements active
Useless condition fence	Mineral Agreement
Unknown condition fence	Active Detential Vulnerable
· · · Overhead newerline	Potential Vulnerable Area for flooding
 × × Overhead powerline Water Bipolines 	High river flood extent
Water Pipelines	Medium river flood
 Water Supply Points Vindicated Pight of Way 	extent
— Vindicated Right of Way	Low river flood extent
Asserted Right of Way	Drinking Water Protected Area
Coro Paths	
Core Paths	
LDFP West Highland Way	
Unknown Timber Transport Route	· · · · · · · · · · · · · · · · · · ·
Agreed Timber Transport Route	Forest entrances - timber, pedestrian Rhodo? River status
Consultation Timber Transport Route	Other conservation interest
Excluded Timber Transport Route	
Severely Restricted Timber Transport Route	
forest_roads	
	Km N
) 1 2	3 4

Reproduced by permission of Ordnance Survey on behalf of HMSO. © Crown copyright and database right [2021]. All rights reserved. Ordnance Survey Licence number [100021242].

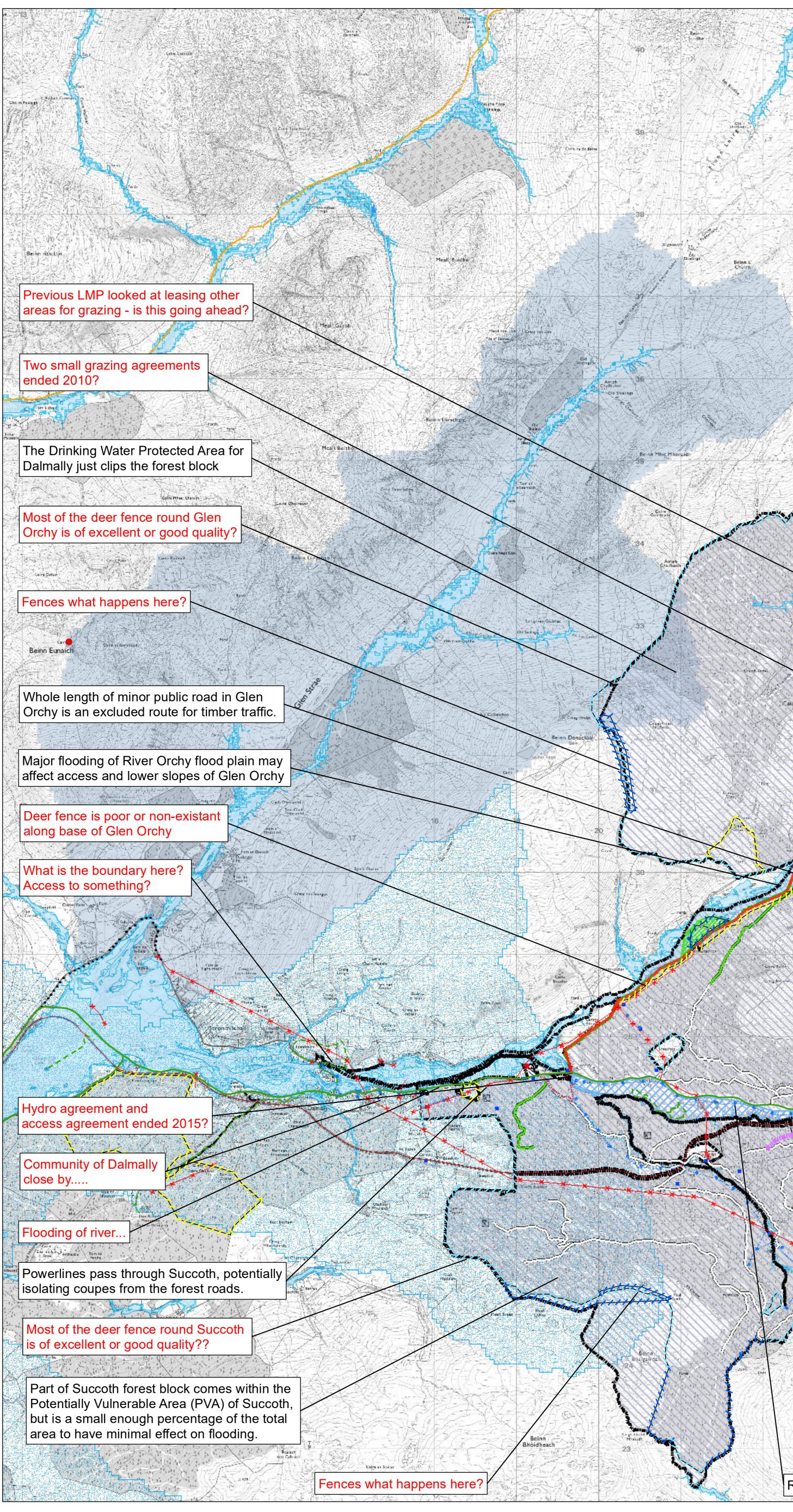
© Getmapping Plc and Bluesky International Limited 2021.

Scotland's National Forest Estate is responsibly managed to the UK Woodland Assurance Standard.





Coilltearachd agus Fearann Alba



Glen Orchy Glen Lochy Land Management Plan Context Non Designations map

Lorn

Meall nan Gabhar Wind is funnelled along Glen Lochy and has Recent hydro scheme is still a bit raw. caught the exposed western coupe edges

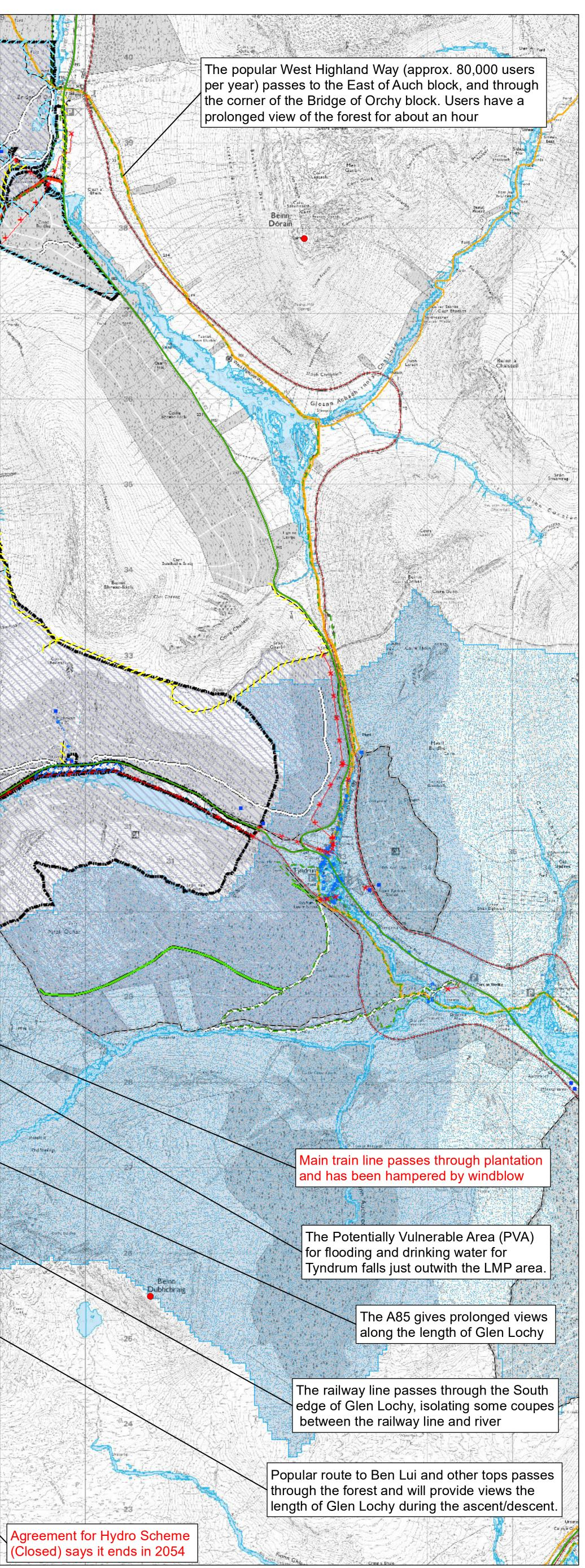
Beinn Chleibh

cor

Ben Lui Iacional Nature Reserve

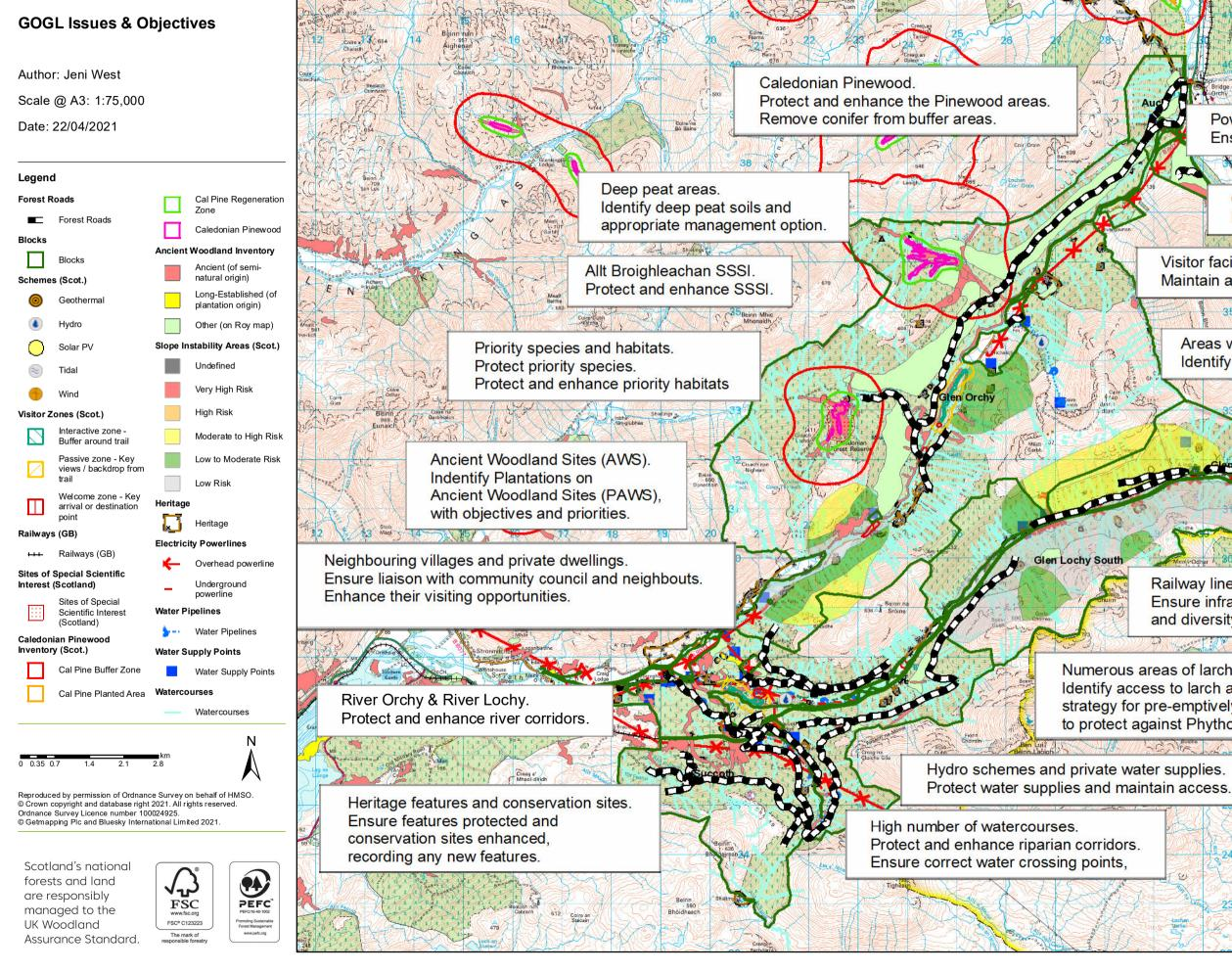
Ben Lui/

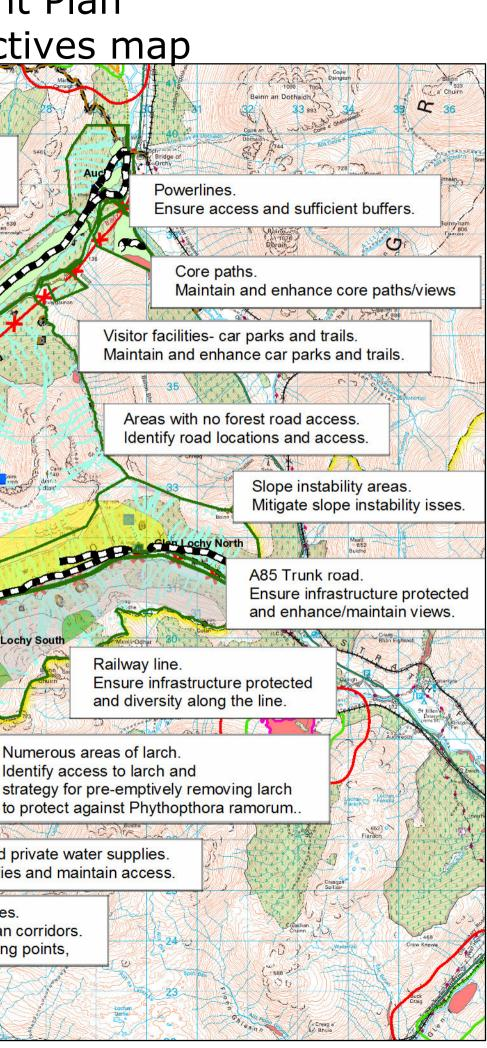
Agreement for Hydro Scheme





Glen Orchy Glen Lochy Land Management Plan Issues and Objectives map





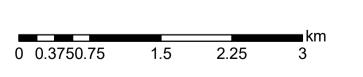


Forestry andCoilltearachd agusLand ScotlandFearann Alba

GOGL Slope instability areas

Author: Jeni West Scale @ A1: 1:40,000 Date: 20/01/2021

Legend	d de la constante de
Blocks	
	Blocks
Slope In	stability Areas (Scot.)
	Undefined
	Very High Risk
	High Risk
	Moderate to High Risk
	Low to Moderate Risk
	Low Risk



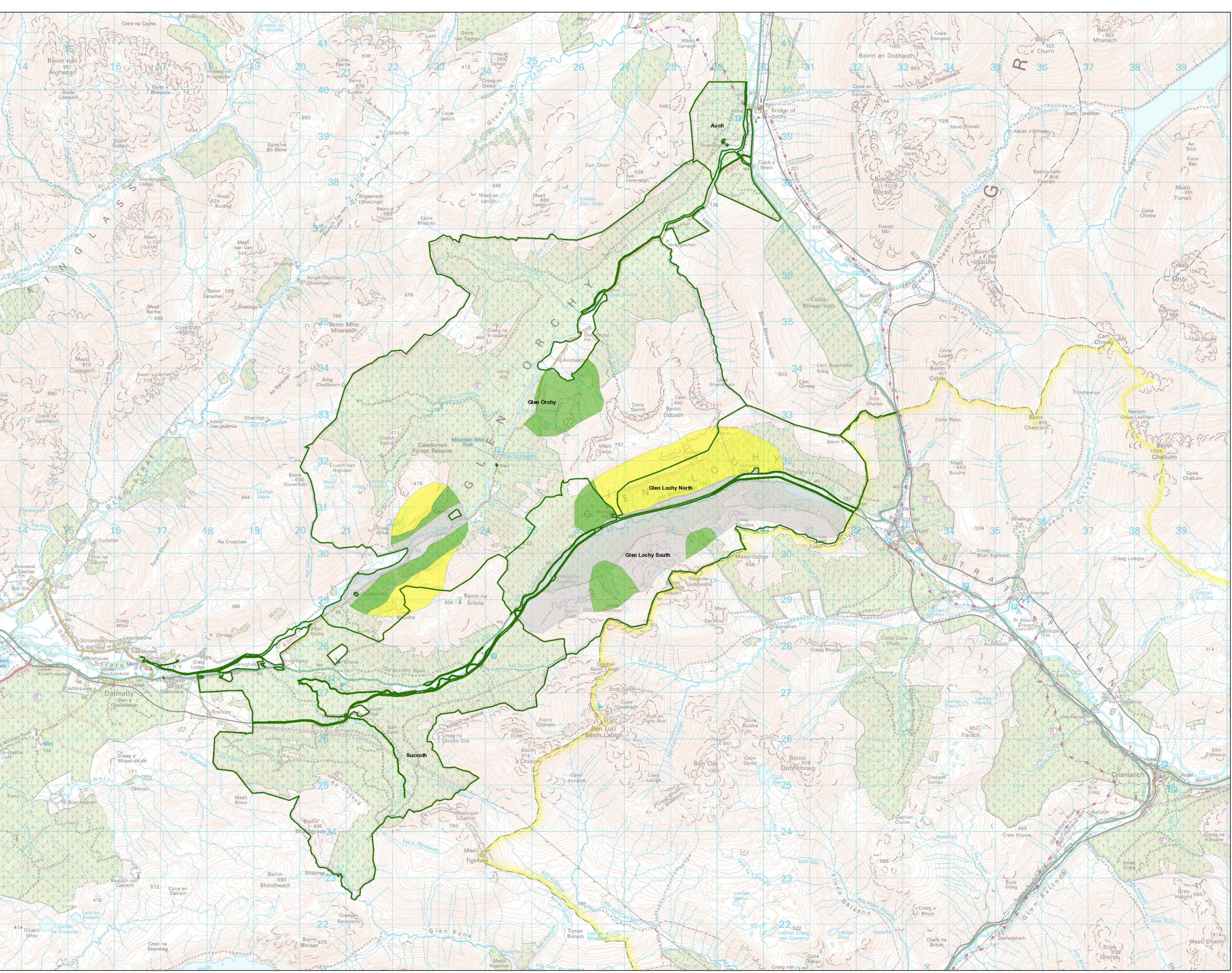
Ν

Reproduced by permission of Ordnance Survey on behalf of HMSO. © Crown copyright and database right 2021. All rights reserved. Ordnance Survey Licence number 100024925. © Getmapping Plc and Bluesky International Limited 2021.

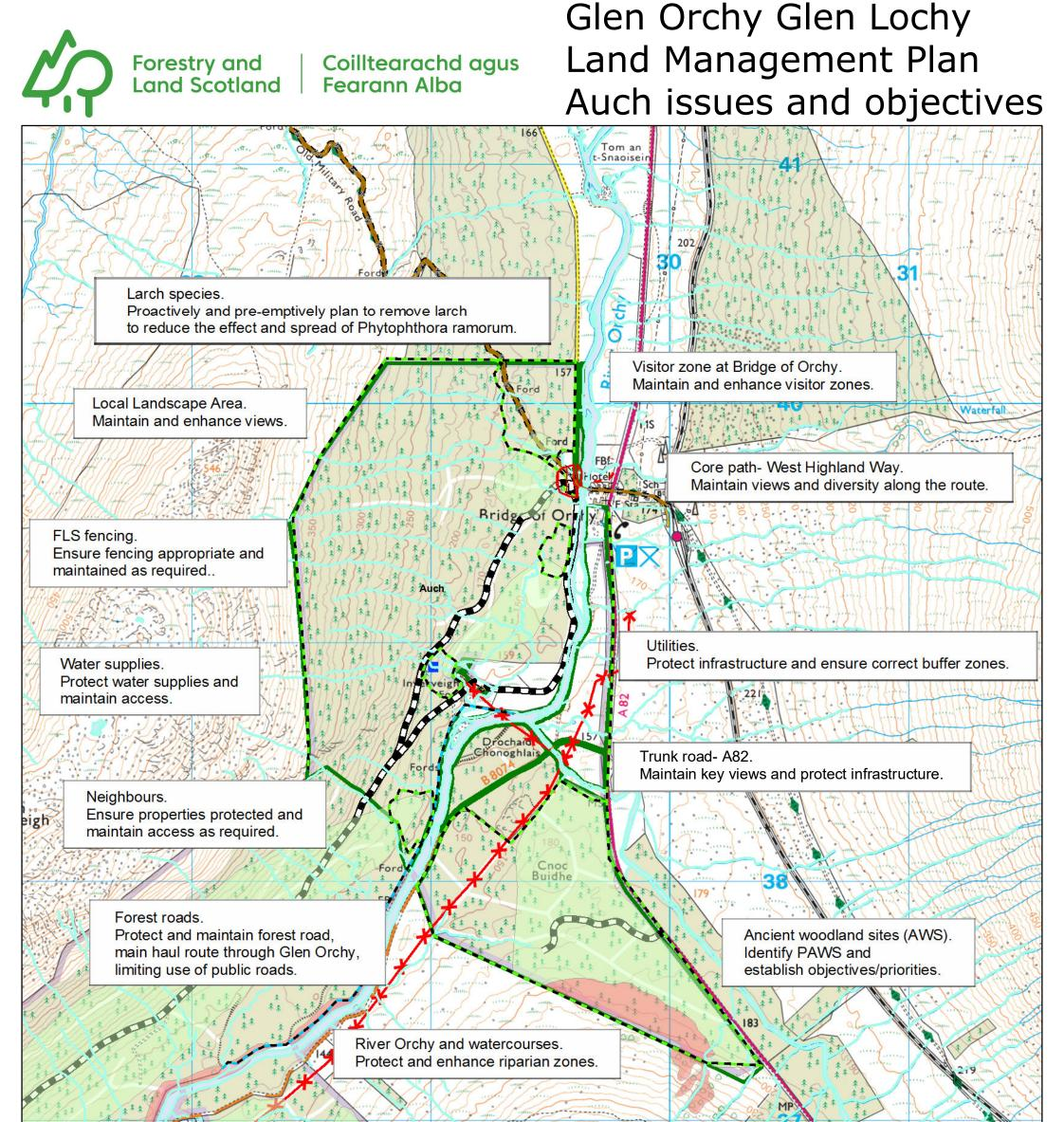
Scotland's national forests and land are responsibly managed to the UK Woodland Assurance Standard.













χ



Visitor Zones (Scot.)


Auch-Issues&Objectives

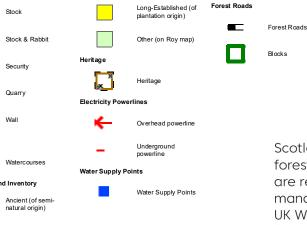
HMSO. © Crown copyright and database right 2021. All rights reserved. Ordnance Survey Licence number 100024925. © Getmapping Plc and Bluesky International Limited 2021

Scale @ A3: 1:15,000

Date: 03/05/2021

Author: Jeni West





Scotland's national forests and land are responsibly managed to the UK Woodland Assurance Standard.

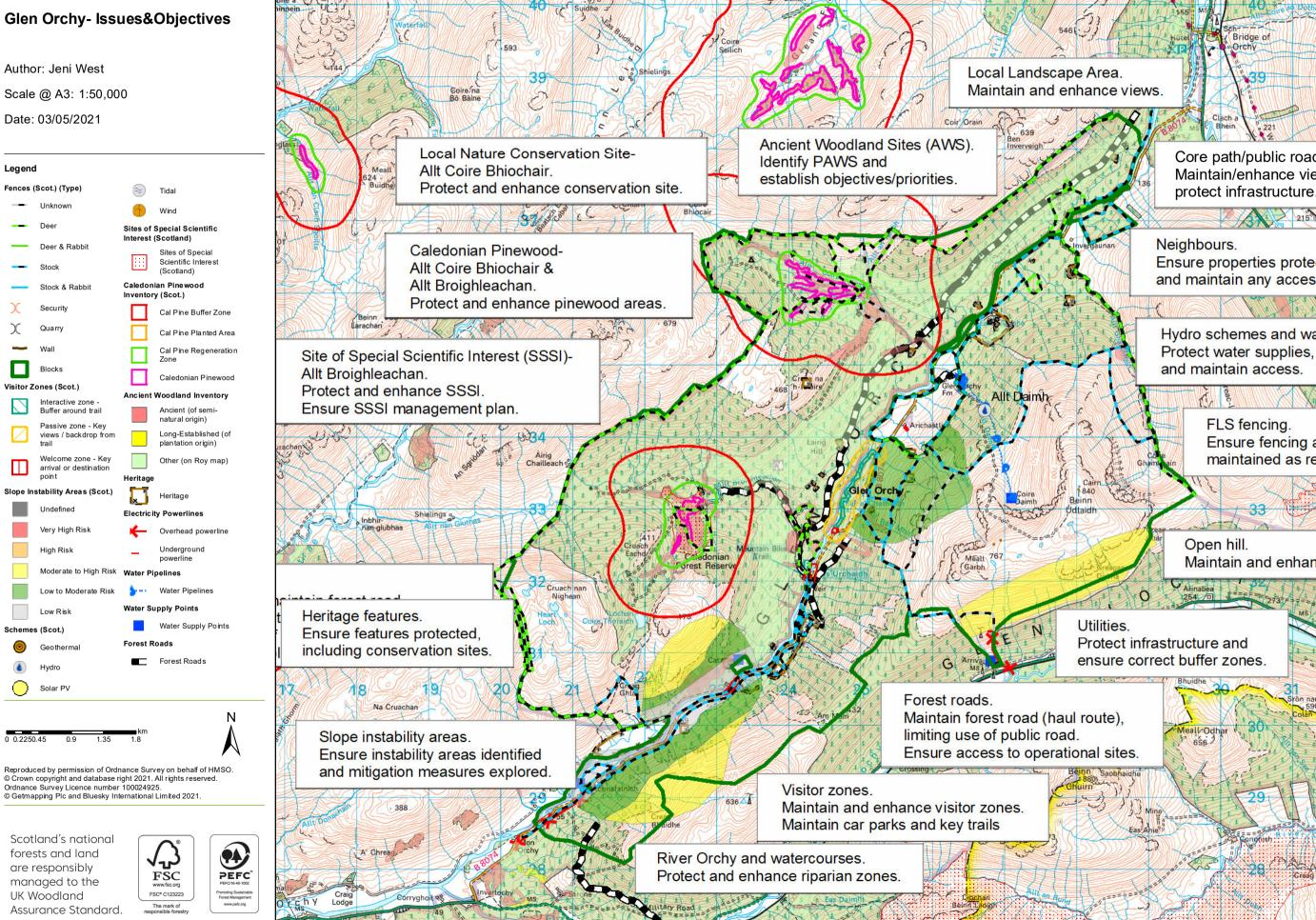


FSC

FSC® C123223



Glen Orchy Glen Lochy Land Management Plan Glen Orchy issues and objectives



Core path/public road- B8074. Maintain/enhance views and protect infrastructure.

Ensure properties protected and maintain any access as required.

Fuaran

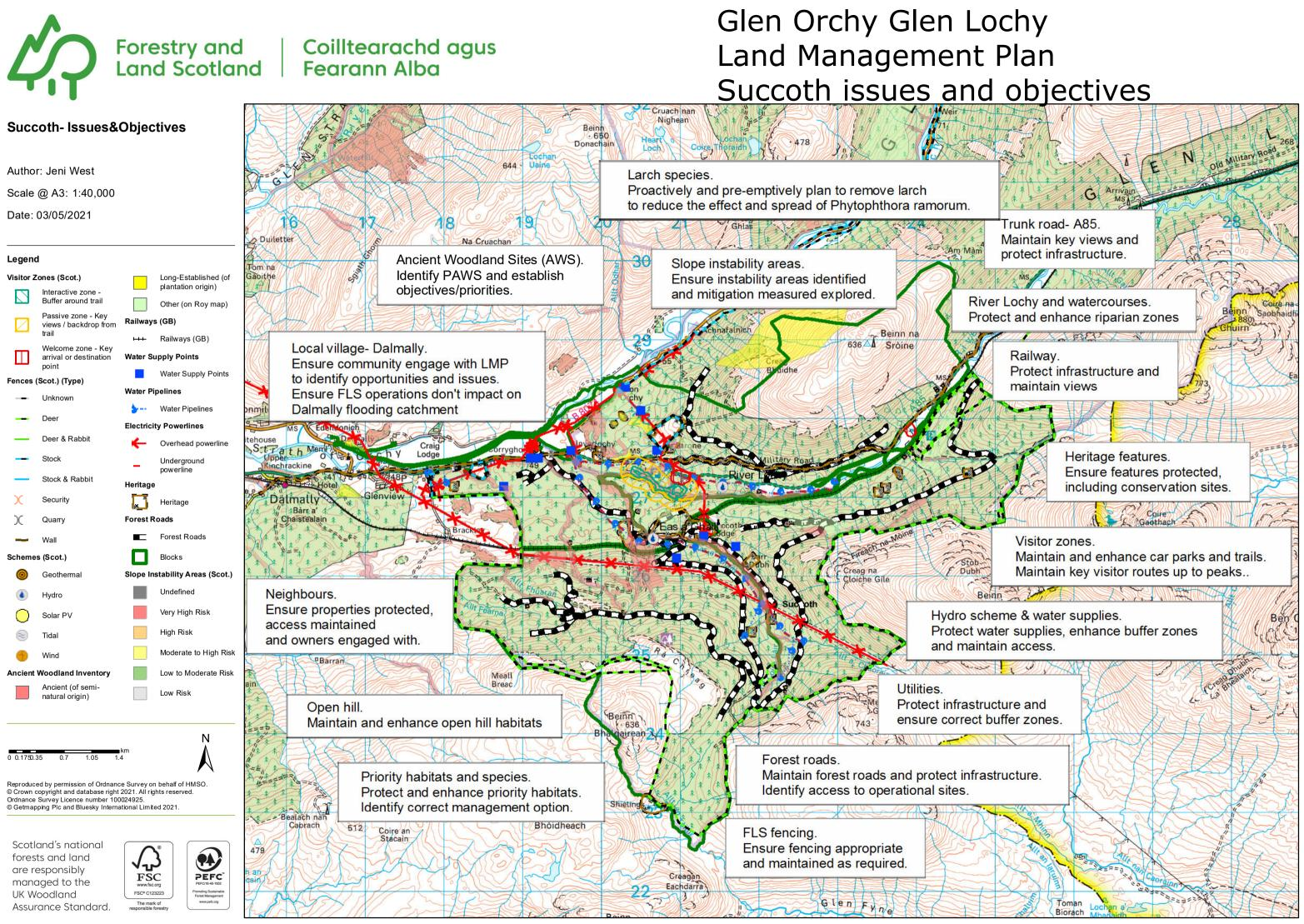
Hydro schemes and water supplies. Protect water supplies, enhance buffers and maintain access.

> Ensure fencing appropriate and maintained as required.

Maintain and enhance open hill habitats.









Glen Orchy Glen Lochy Land management plan Glen Lochy issues and objectives

