

## 07a.

### **Hartwood Forests LMP Current species map**

Author: Sandy Davidson Scale @ A2: 1:10,000 Date: 16/02/2024

### Legend

Land Management Plan boundary

Sub-compartment boundaries

#### Component visualisation (species)

Native Mixed/Other Broadleaves

Other/Mixed Broadleaves

Other/Mixed Conifers

Douglas Fir

Larch

Lodgepole Pine


Norway Spruce

Scots Pine

Sitka Spruce

No Species

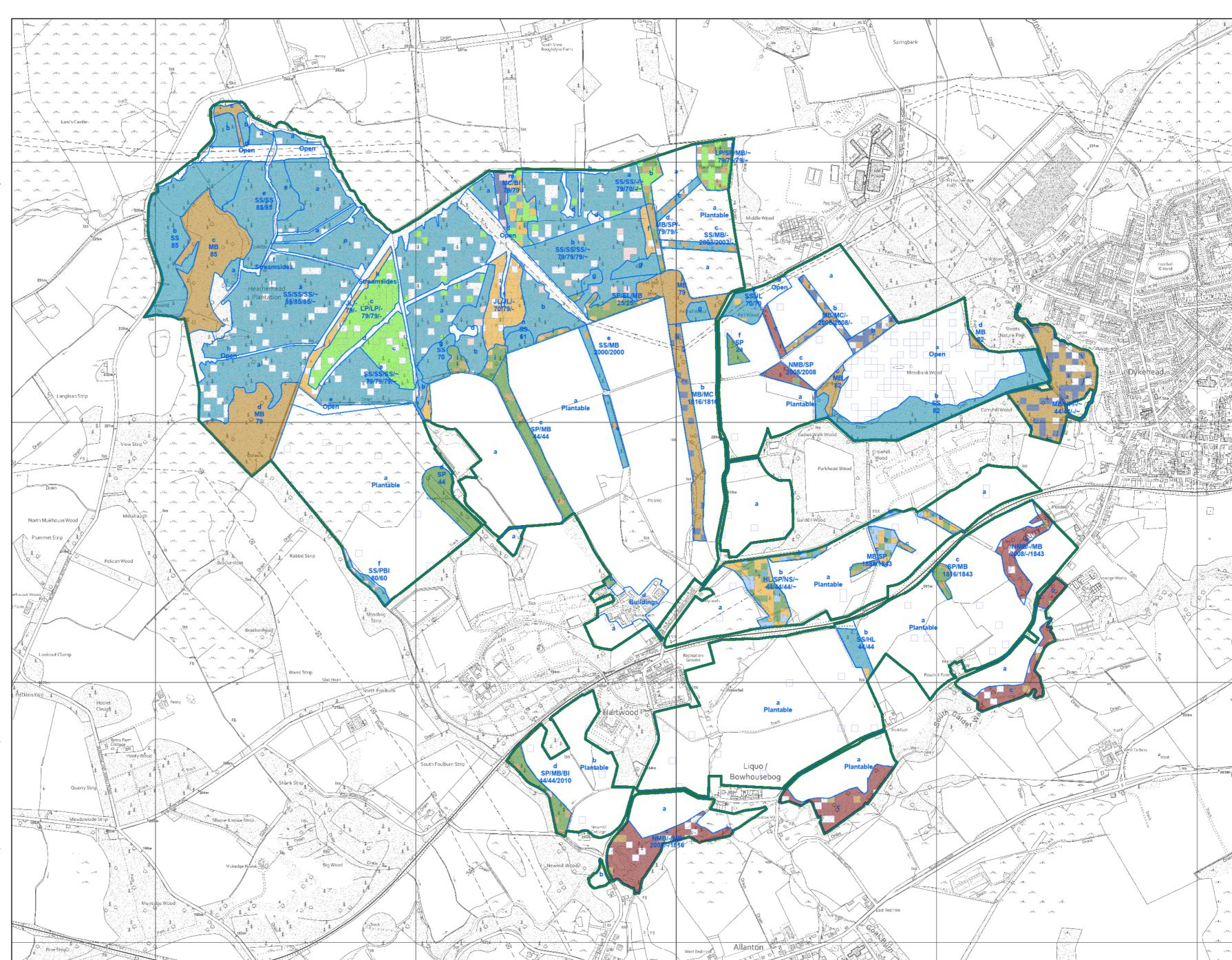




Scotland's national forests and land are responsibly managed to the **UK Woodland** Assurance Standard.







## 07b.

## **Hartwood Forests LMP Current yield map**

Author: Sandy Davidson Scale @ A2: 1:10,000 Date: 16/02/2024

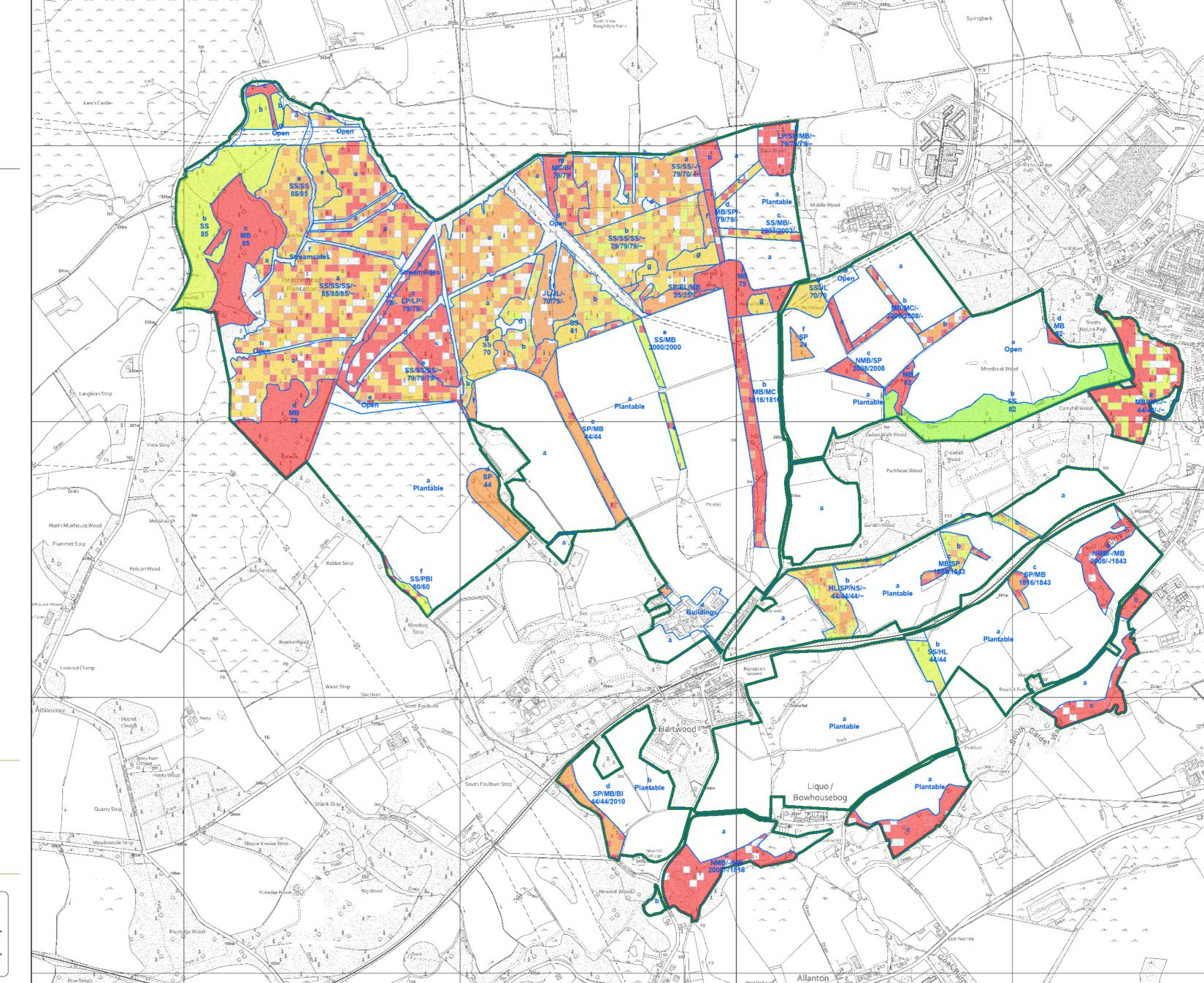
### Legend

Land Management Plan boundary

Sub-compartment boundaries

#### Component visualisation (yield class)

18 - 22





Reproduced by permission of Ordnance Survey on behalf of HMSO. © Crown copyright and database right 2024. All rights reserved. Ordnance Survey Licence number 100024925.

© Getmapping Plc and Bluesky International Limited 2024.

Scotland's national forests and land are responsibly managed to the UK Woodland Assurance Standard.







#### 07c.

# Hartwood Forests LMP Agricultural land capability

Author: U322393

Scale @ A3: 1:25,000

Date: 24/08/2023

#### Legend

Land Management Plan boundary

Hartwood Home Farm Aquisition

# Land Capability for Agriculture

LCA 4.1 (narrow range of crops)

LCA 4.2 (primarily suited to grazing)

LCA 5.2 (improved grassland)

LCA 5.3 (improved grassland)

LCA 888 (urban)





Reproduced by permission of Ordnance Survey on behalf of HMSO. © Crown copyright and database right [2023]. All rights reserved. Ordnance Survey Licence number [100021242]. © Getmapping Plc and Bluesky International Limited 2023.

Scotland's National Forest Estate is responsibly managed to the UK Woodland Assurance Standard.





